ENVIRONMENTAL RESEARCH

LETTERS

TOPICAL REVIEW • OPEN ACCESS

The quest for seafloor macrolitter: a critical review of background knowledge, current methods and future prospects

To cite this article: Miquel Canals et al 2021 Environ. Res. Lett. 16 023001

View the <u>article online</u> for updates and enhancements.

ENVIRONMENTAL RESEARCH

LETTERS



OPEN ACCESS

RECEIVED

17 August 2020

REVISED

16 October 2020

ACCEPTED FOR PUBLICATION

2 November 2020

PUBLISHED

19 January 2021

Original content from this work may be used under the terms of the Creative Commons Attribution 4.0 licence.

Any further distribution of this work must maintain attribution to the author(s) and the title of the work, journal citation and DOI.



TOPICAL REVIEW

The quest for seafloor macrolitter: a critical review of background knowledge, current methods and future prospects

Miquel Canals¹, Christopher K Pham², Melanie Bergmann³, Lars Gutow³, Georg Hanke⁴, Erik van Sebille⁵, Michela Angiolillo⁶, Christos Lene Buhl-Mortensen⁶, Alessando Cau⁶, Christos Ioakeimidis¹⁰, Ulrike Kammann¹¹, Lonny Lundsten¹², George Papatheodorou¹³, Autun Purser³, Anna Sanchez-Vidal¹, Marcus Schulz¹⁴, Matteo Vinci¹⁵, Sanae Chiba¹⁶, François Galgani¹७, Daniel Langenkämper¹⁶, Tiia Möller¹ゥ, Tim W Nattkemper¹⁶, Marta Ruiz²⁰, Sanna Suikkanen²¹, Lucy Woodall²², Elias Fakiris¹³, Maria Eugenia Molina Jack¹⁵ and Alessandra Giorgetti¹⁵

- ¹ GRC Geociències Marines, Departament de Dinàmica de la Terra i de l'Oceà, Universitat de Barcelona, Martí i Franquès s/n, 08028 Barcelona, Spain
- Okeanos/MAR—Instituto do Mar, Departamento de Oceanografia e Pescas, Universidade dos Açores, Rua Prof. Doutor Frederico Machado, 9901-862 Horta, Faial, Ilhas dos Açores, Portugal
- ³ Alfred-Wegener-Institut, Helmholtz-Zentrum für Polar-und Meeresforschung, Am Handelshafen 12, D-27570 Bremerhaven, Germany
- ⁴ European Commission, Joint Research Centre (JRC), Via Enrico Fermi 2749, I-21027 Ispra, Italy
- Utrecht University, Institute for Marine and Atmospheric Research, Princetonplein 5, 3584 CC Utrecht, The Netherlands
- ⁶ Istituto Superiore per la Protezione e Ricerca Ambientale (ISPRA), Area per la tutela della biodiversità, degli habitat e speciemarine protette (BIO-HBT), Via Vitaliano Brancati 60, 00144 Roma, Italy
- Stazione Zoologica Anton Dohrn (SZN), Via Po 25, 00198 Rome, Italy
- Institute of Marine Research, P.O. Box 1870 Nordnes, N-5817 Bergen, Norway
-) Università di Cagliari, Dipartimento di Scienze della Vita e dell'ambiente, Via Tommaso Fiorelli 1, 09126 Cagliari, Italy
- ¹⁰ UN Environment/Mediterranean Action Plan Coordinating Unit, Barcelona Convention Secretariat, Vas. Konstantinou 48, Athens 11635, Greece
- 11 Thünen Institute of Fisheries Ecology, Herwigstr. 31, 27572 Bremerhaven, Germany
- Monterey Bay Aquarium Research Institute, 7700 Sandholdt Road, Moss Landing, CA 95039, United States of America
- Department of Geology, University of Patras, 26504 Patras, Greece
- Universität Osnabrück, Fachbereich Mathematik/Informatik, Albrechtstraße 28a, 49076 Osnabrück, Germany
- 15 Istituto Nazionale di Oceanografia e di Geofisica Sperimentale (OGS), Borgo Grotta Gigante 42/c, 34010 Sgonico, Trieste, Italy
- Research Institute for Global Change (RIGC), Japan Agency for Marine-Earth Science and Technology (JAMSTEC), 2-15 Natsushimacho, Yokosuka 237-0061, Japan
- 17 IFREMER, Laboratoire LER/PAC, immeuble Agostini, ZI Furiani, 20600 Bastia, la Corse, France
- Biodata Mining Group, Faculty of Technology, Bielefeld University, PO Box 100131, D-33501 Bielefeld, Germany
- University of Tartu, Estonian Marine Institute, Mäealuse 14, Tallinn 12618, Estonia
- Baltic Marine Environment Protection Commission, Katajanokanlaituri 6 B, FI-00160 Helsinki, Finland
- ²¹ Finnish Environment Institute (SYKE), Marine Research Centre, Latokartanonkaari 11, 00790 Helsinki, Finland
- ²² Department of Zoology, University of Oxford, Oxford OX1 3SZ, United Kingdom

 $\hbox{E-mail:} \ miquel can als @ub.edu\ and\ georg.hanke @ec.europa.eu$

Keywords: seafloor, marine litter, trawl surveys, visual surveys, deep sea, modelling, data harmonisation

Abstract

The seafloor covers some 70% of the Earth's surface and has been recognised as a major sink for marine litter. Still, litter on the seafloor is the least investigated fraction of marine litter, which is not surprising as most of it lies in the deep sea, i.e. the least explored ecosystem. Although marine litter is considered a major threat for the oceans, monitoring frameworks are still being set up. This paper reviews current knowledge and methods, identifies existing needs, and points to future developments that are required to address the estimation of seafloor macrolitter. It provides background knowledge and conveys the views and thoughts of scientific experts on seafloor marine litter offering a review of monitoring and ocean modelling techniques. Knowledge gaps that need to be tackled, data needs for modelling, and data comparability and harmonisation are also discussed. In addition, it shows how research on seafloor macrolitter can inform international protection and conservation frameworks to prioritise efforts and measures against marine litter and its deleterious impacts.

List of acro	onyms	MITgcm	Massachusetts Institute of Technology General Circulation Model
ALDFG	abandoned, lost or otherwise dis- carded fishing gear	MSFD Mt	Marine Strategy Framework Directive Million metric tons
AUV	Autonomous underwater vehicle	mwd	metres of water depth
AWARE	Action with awareness regarding edu-	NASA	National Aeronautics and Space
AWAKE	cation (AWARE Foundation)		Administration (USA)
AWI	Alfred Wegener Institute	NS-IBTS	North Sea International Bottom Trawl
BIIGLE			Survey (from table 1)
DIIGLE	BioImage Indexing, Graphical	OGCM	Ocean General Circulation Model
DITC	Labeling and Exploration	OSPAR	Convention for the Protection of the
BITS	Baltic International Trawl Survey Collaborative and Automated Tools		Marine Environment of the North-
CATAMI	for Analysis of Marine Imagery		East Atlantic (formerly Oslo and Paris
CNR	Consiglio Nazionale delle Ricerche		Conventions)
	(National Research Council)	PANGAEA	Data Publisher for Earth & Environ-
DSV	Deep Submergence Vehicle		mental Science (a digital data library
EC	European Commission		and a data publisher for Earth system
ECOTAXA	A tool for the taxonomic classification		science, which services are generally
	of images of plankton		open for archiving, publishing, and
EMODnet	European Marine Observation and		re-usage of data)
	Data Network	PAPARA(ZZ)I	
EU	European Union		graphs And Rapid Analysis (of Zillions
G7	Group of Seven, an international		and Zillions) of Images
	forum including the seven countries	RecoMIA	Recommendations for marine image
	with the largest advanced economies		annotation
	in the world according to the Inter-	RF	random forests (a type of machine-
	national Monetary Fund: Canada,		learning algorithm)
	France, Germany, Italy, Japan, the	ROI	region of interest (in imagery)
	United Kingdom, and the United	ROMS	Regional Ocean Modeling System
	States	ROV	Remotely Operated Vehicle
G20	Group of 20, an international forum	RSC	Regional Sea Convention
G20	for the governments and central bank	SCUBA	Self-Contained Underwater Breathing
	governors from 19 countries and the		Apparatus (equipment used to breathe
	EU		underwater)
GES	Good environmental status (within	SI	International System of Units
	the MSFD)	SOV	Soviet (from table 1)
GOC	Grande Ouverture avec Côtés (a newly	SQUIDLE	A centralised web-based framework
	designed single trawling gear pro-		for management, exploration and
	moted by MEDITS)		annotation of marine imagery
GOV	Grande Ouverture Verticale (kind of	TUC	Towed Underwater Camera
	trawl net)	TV	Trawl vessel (from table 1)
GRID	Global Resource Information Data-	TVL	Trawl vessel large (from table 1)
GIGE	base	TVM	Trawl vessel medium (from table 1)
GUI	graphical user interface	TVS	Trawl vessel small (from table 1)
HOV	Human occupied vehicle	UN	United Nations
IAS	Institute of anthropic impacts and	UNEA	United Nations Environmental
1110	sustainability in the marine environ-		Assembly
	ment	UNEP	United Nations Environment Program
IBTS	International Bottom Trawl Survey	US	United States (of America) (from
ICES	International Council for the Explora-		table 1)
TOES	tion of the Sea	USBL	ultra-short baseline transponders
IUCN	International Union for Conservation	VARS	Video Annotation and Reference Sys-
10011	of Nature		tem
IFREMER	Institut Français de Recherche pour	WHOI	Woods Hole Oceanographic Institute
TENTER	l'Exploitation de la Mer		

1. Introduction

The leakage of human waste into the ocean, whether directly from ships and other maritime platforms or from land, is affecting the ocean and its ecosystems. Large quantities of waste, including an estimated 8 Mt of plastics from land alone in 2010 (Jambeck et al 2015), enter the oceans every year. The overall figure for plastic waste leakage has been recently updated

Online portal for marine litter from

INfrastructure for SPatial InfoRma-

Japan's Agency for Marine-Earth Sci-

Institute

INSPIRE

JAMSTEC

LITTERBASE

MBARI

MEDITS Mediterranean International Trawl

tion in Europe

ence and Technology

Joint Research Centre

Survey

by Borrelle et al (2020) to 19-23 Mt for all aquatic ecosystems in 2016. Yet, global annual waste generation is projected to jump from 2.0 billion tons in 2016 to ca. 3.4 billion tons over the next 30 years, with plastics accounting for \sim 12% (\approx 242 Mt) of this refuse (Kaza et al 2018). Other modelled predictions range from 20-53 to 90 Mt a year, depending on scenarios, of plastic emissions to the world's aquatic ecosystems by 2030 (Borrelle et al 2020). The amount of plastics entering the environment is thus likely to increase significantly (Geyer et al 2017), even under ambitious system change management scenarios (Lau et al 2020). Still, we currently do not know where 99% of the plastic debris that made its way into the oceans is (van Sebille et al 2015). Given that approximately half of the plastics produced is heavier than seawater (Engler 2012), a large proportion can be expected to sink directly to the ocean floor, which would constitute a major sink (Woodall et al 2014). Even initially buoyant litter is expected to eventually settle to the seafloor after suffering alterations through a variety of physical, physicochemical, biochemical and biological processes (Kukulka et al 2012, Tubau et al 2015, Besseling et al 2017, Katija et al 2017, Kooi et al 2017, Porter et al 2018, de Haan et al 2019, Wieczorek et al 2019, Tekman et al 2020, van Sebille et al 2020). In the absence of light, a steady low temperature and comparatively low-energy regime (except in shallow coastal areas), plastic items on the seafloor can be assumed to be stable, though breakdown may occur at poorly known rates (Napper and Thompson 2019). Thus, there is mounting evidence that quantities of litter on the seafloor are growing continuously (Tekman et al 2017, Gerigny et al 2019).

Marine litter (or marine debris) is described as 'any persistent, manufactured or processed solid material discarded, disposed of or abandoned in the marine and coastal environment' (UNEP 2005). This includes plastic material leakage from diverse pathways including those of terrestrial (e.g. rivers, coastal landfills) or marine (e.g. loss of fishing gear, direct garbage dumping) origins. While marine litter occurs in a continuous size spectrum from nanoparticles to items many metres in dimension, size categories have been defined for monitoring purposes. The size class >25 mm is referred to as macrolitter, being the fraction that can be monitored by visual census and collected in bottom trawls. However, litter also enters the environment as very small particles, the so-called microlitter or microplastics (≤ 5 mm), which is emitted in this size or derived from fragmentation of larger plastic items. This review focuses on large debris (i.e. macrolitter) on the seafloor.

Litter on beaches raises awareness of the extent of litter pollution to the general public, however the seafloor is out of sight to most of society, even at short distances from the shore. Reports of benthic accumulation areas support the hypothesis that the seafloor represents an ultimate sink for all materials lost

and discarded unless intercepted by beaches (but see Lebreton *et al* 2019, Pham *et al* 2020). Indeed, 8000 litter items km⁻² (Tubau *et al* 2015) and 20 000 items km⁻¹ (Pierdomenico *et al* 2019) have been estimated to sit on the deep seafloor in the Mediterranean Sea. These figures could be even larger in other areas, for which no data exist. Vast areas of the seafloor remain to be mapped and many species have yet to be discovered (Ramirez-Llodra *et al* 2010). The assessment of the abundance, distribution, and effects of marine litter on the ocean floor is therefore challenged by our limited knowledge of this environment.

In general terms, sources of seafloor litter are commonly classified as either land- or sea-based. Sea-based sources of marine litter include mostly merchant shipping and fisheries-related activities but also cruise and leisure shipping, aquaculture, military fleets and oil and gas exploration and production. Land-based sources involve those related to activities along the shoreline and riverbanks, such as landfills, littering and inefficient waste management. They may also include wind transport of light litter. Landsourced litter can be a major fraction of total litter in coastal waters (figures 1(a)-(d)), which flow from distant inland sources through riverine and aeolian transport. Extreme events such as heavy rainfalls, river floods, sewage overflow, coastal storms, hurricanes and tsunamis can carry large amounts of debris to beaches and coastal waters in a matter of a few hours or days, part of which subsequently spreads seawards and settles to the seafloor (Galgani et al 2000, Thiel et al 2013, Galgani 2015, Maximenko et al 2018, Murray et al 2018). Seafloor litter can harm marine organisms of all sizes by various mechanisms, including entanglement, smothering and ingestion (Kühn et al 2015). Although many observations have been made, the pathways, distribution and true extent of the harm of litter on biota on the seafloor are largely unknown.

Targets and standards such as those of the MSFD (European Commission 2008) of the EU, resolutions and decisions of the UNEA (several years), declarations of the G7 and G20 assemblies, and agreements of the RSCs, have recognised the need for action to minimise marine litter. Resulting activities include the EU Directive on the Reduction of the Impact of Certain Plastic Products on the Environment (European Union 2019), the revision of the EU Port Reception Facilities Directive (European Commission 2018), the UN Global Partnership against Marine Litter (www.unenvironment.org/explore-topics/ oceans-seas/what-we-do/addressing-land-based-poll ution/global-partnership-marine), an aggravation of multiple-polymer plastic exports under the Basel Convention, and Regional Action Plans against Marine Litter. For planning, prioritisation and monitoring of the effectiveness of measures, these schemes rely on scientifically sound quantitative assessments of litter and its impacts on different marine



Figure 1. Land-sourced litter paving erosive channels in the Messina Strait, Central Mediterranean Sea (a)–(d). Plastics are the dominant component amidst a noticeable diversity of litter types and objects shown in the pictures. The images were taken during fall 2016 at 415 (a), 550 (b) and (c), and 575 (d) mwd. All scale bars are 20 cm. Photographs taken with *POLLUX III* ROV, courtesy of M Pierdomenico and D Casalbore from the CNR, and F Chiocci from the University of Rome La Sapienza, Italy.

environments and their inhabitants. In this respect, it is important to keep in mind that seafloor litter is often investigated opportunistically, and relies on methodologies used to address research questions that do not focus on marine litter (e.g. fish stock assessments, which yield physical samples as by-catch in bottom trawls). Similarly, camera footage obtained by (un-)manned vehicles and other devices, originally designed for other ecological or geological purposes, is also used to quantify benthic pollution. In operational terms, different tools are employed at different depths (Galgani *et al* 2013b).

The paragraphs above underline the need for larger and more standardised datasets and procedures providing more information for more robust decision making on the protection and management of marine ecosystems. One major reason for focusing on seafloor marine macrolitter is that there are fewer studies on this litter class compared to studies on smaller size classes and on floating or beached debris. Marine litter seafloor research should move towards a harmonised monitoring approach at large spatial and temporal scales. Given the widespread and cumulative character of seafloor macrolitter and the distinct observation and collection methodologies involved, this paper focuses on (a) providing a synthesis of current knowledge on seafloor macrolitter, and (b) performing a methodological review from where lessons for future work could be extracted.

2. Marine litter: boosted scientific production and databases

With the rising awareness of marine litter, an increasing number of studies have been undertaken spurring a surge of publications in the last decade (figure 2). Data on marine litter have been derived mostly

from national programs for MSFD implementation, Regional seas monitoring programs, project-related surveys, and research activities at large. The number of studies specifically focussing on seafloor litter is, however, still rather minor. In 2019 it represented less than 1/4 of all studies on marine litter, microplastics excluded (figure 2(a)), and about 1/7 of all studies on marine litter, microplastics included (figure 2(b)). Furthermore, not all information is readily accessible, as at present there is no common reporting template for seafloor litter.

Attempts to compile available information on marine litter at the global scale, including seafloor litter, have been made on the AWI's online portal LIT-TERBASE (https://litterbase.awi.de/; Bergmann et al 2017), which pools data from peer-reviewed publications and provides analyses and maps of litter distribution and impacts. They show that all ocean basins contain litter (figure 3(a)–(d)). While plastics account globally for 75% of marine debris, on the seafloor they comprise 62%. LITTERBASE also shows that despite the recently increasing research effort, the spatial coverage of data is still limited and highly unbalanced. For example, until 2019 there was only one study available for the whole of the Indian Ocean seafloor (Woodall et al 2015) and less than a handful of studies published on the South Atlantic and Southeast Pacific. The degree of pollution in the vast expanse of the open oceans is also largely unknown as most research focuses on coastal areas, European seas, North America, and the Western Pacific.

JAMSTEC established the Deep-sea Debris Database (www.godac.jamstec.go.jp/catalog/dsdebris/e/; Chiba *et al* 2018), which provides access to georeferenced imagery of litter mostly from the deep Pacific Ocean taken during the institute's many submersible dives since the 1980s. Regional initiatives

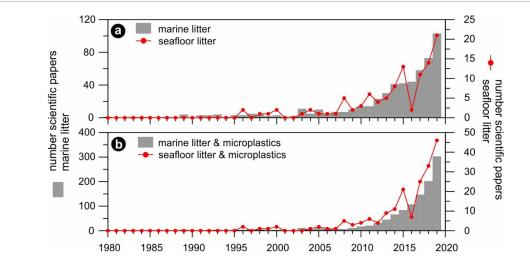


Figure 2. (a) Number of peer-reviewed papers on marine litter and microplastics (left axis, grey bars, from 0 to 120) either beached, floating or on the seafloor, and on seafloor litter (right axis, red curve, from 0 to 25) published between 1980 and 2019 extracted from *Scopus*. Search terms in title, abstract or keywords included 'marine litter' or 'macrolitter' or 'marine debris', and 'sea surface' or 'beach' or 'float*' or '*floor' or 'deep sea', but not 'microplastic*'. Amongst the latter, only the terms '*floor' or 'deep sea' are considered in the right axis. (b) Same searches including 'microplastic*' (left axis, grey bars, from 0 to 400; and right axis, red curve, from 0 to 50). The asterisks (*) mean that every word including the search term with asterisk has been considered in the search (e.g. '*floor' vs. 'seafloor' or 'sea-floor'). Beware of differential scaling of the two ordinates.

and project-based databases provide useful data portals. For example, the EMODNet Chemistry portal for marine data is currently compiling project data on benthic litter at the European scale (www.emodnet.eu/emodnet-chemistry-litter-data-maps-first-release). Another good example is the MBARI video annotation database including records from 1989 onwards (Schlining *et al* 2013). Citizen science is also a growing component, as shown by the Dive Against Debris program of the AWARE Foundation, which relies on SCUBA divers (AWARE Foundation 2015; Consoli *et al* 2020a). While expanding the spatial and temporal scales of knowledge, initial instruction and quality control of such data is essential (see section 6.2)

3. Litter typology

Litter can be classified according to a variety of criteria including size, material type, item description or use. The classification of litter results from a number of conventions made for practical reasons. While there is need to report litter in SI units, i.e. through weight and number, associated information on the precise material composition is rarely available. The longest dimension of items is often used to describe litter size, but often does not provide a complete picture. The size of some litter objects can be inferred from their identification (e.g. 0.5 l beverage bottle), and often the use of size-range classes can provide information as a rough estimate to litter mass. However, depending on the size ranges used, it can result in large uncertainties and non-comparable data if standardised protocols are not used, as is often the case. Very recently, Koelmans et al (2020) have provided a method for accurate interchange between number, volume, and

mass concentrations of microplastics using probability density functions. It would be worth exploring if such a method could also work for marine macrolitter or, at least, for some macrolitter types (e.g. macroplastics).

Size classes and the terms used to refer to them are not currently standardised. The terms, macro-, meso- and microlitter are defined respectively as objects larger than 25 mm, which are visible from greater distances; items between 25 and 5 mm, requiring specific methods for standardised sampling; and particles smaller than 5 mm (MSFD GES Technical Subgroup on Marine Litter 2011) and were applied in scientific papers (e.g. Haseler et al 2018, Cowger et al 2020) and citizen science protocols (e.g. Baleta et al 2017). Megalitter has also been used for very large items such as shipwrecks or containers, however others such as Mordecai et al (2011) proposed a semiquantitative size scale for litter objects: (a) small for objects <10 cm, (b) medium for litter of 10-50 cm, and (c) large for litter >50 cm.

For trawl-sampled seafloor litter (see section 6.2), six size classes based on the litter item area have been proposed with upper limits at 25, 100, 400, 2500, 10 000 and >10 000 cm² (Galgani et al 2013b), where the small class size is determined by the mesh size of the net. It will be important to select and agree on litter classes that are compatible across different types of environments and sampling methodologies. The direct weighing of litter sampled on the seafloor is impractical due to its wet weight, while litter monitored by visual observation cannot be weighed. In addition to standardised size classes, it may be useful to follow a common scheme allowing the semi-quantification of litter masses, enabling comparable survey data across locations and habitats

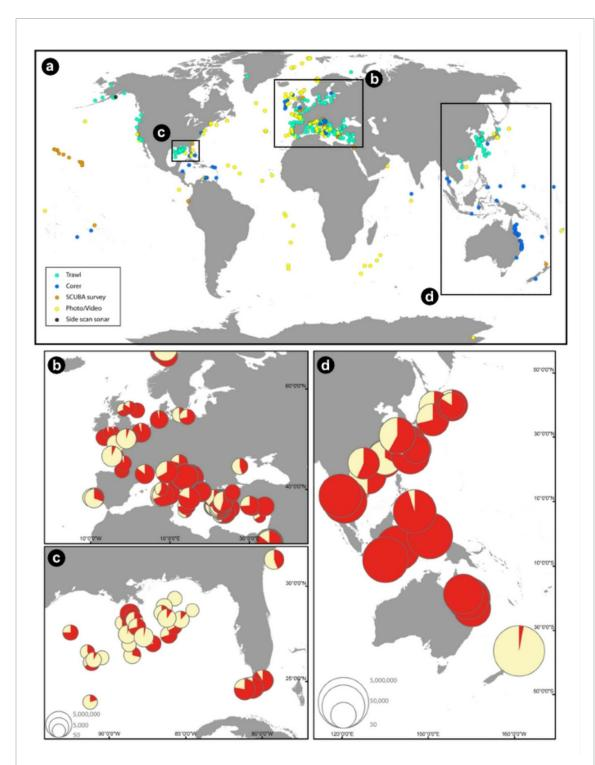


Figure 3. Global distribution of seafloor litter (a) after assessment from different methods (see legend in the upper map lower left corner). Regional maps display seafloor litter densities and the share of plastics (red sections of pie charts) in (b) the NE Atlantic Ocean and the Mediterranean Sea, (c) the Gulf of Mexico, and (d) the Western Pacific Ocean. Seafloor litter densities in (b)–(d) are given as items km^{-2} . Scale for (b) and (c) in the lower left corner of (c). Maps are based on data extracted from LITTERBASE as of September 2019.

While there are only rough size categories (2.5–50 cm as one class) in current use for several beach litter monitoring schemes, for an updated beach macrolitter protocol and for floating macrolitter it is recommended to be classified in size ranges of 2.5–5, 5–10, 10–20, 20–30 and 30–50 cm, and larger than 50 cm (Galgani *et al* 2013b, Fleet *et al* 2020). So far, this situation prevents data comparison across

habitats, surveys, and geographic locations, including the seafloor.

Litter types are described according to categories related to their constituent material (i.e. synthetic polymer, metal, glass/ceramic, paper, processed wood, rubber, chemicals), their use and source (fisheries, construction, packaging), and individual description (e.g. bottle, bag, sheet, net,

rope), which may be specified further (e.g. beverage bottle, oil bottle, rope diameter <1 cm). Analysing seafloor macrolitter data from 146 publications and 822 locations in LITTERBASE shows that plastics are the dominant category in terms of number of items (62%), followed by 'fisheries'-related materials (10%, also including synthetic polymers), metal (8%), glass/ceramics (ca. 4%), textiles (2%) and paper (<1%). By contrast, plastic items accounted for 75%–84% of macrolitter on beaches (https://litterbase.awi.de/; Addamo et al 2017). Polymer types of plastic debris are typically not described in routine monitoring, which compromises comparisons with microlitter monitoring, for which such data are often available.

In European regional seas, seabed macrolitter classifications and protocols for seafloor litter trawling are available for the Mediterranean Sea and Black Sea from MEDITS (Fiorentino et al 2013), and for the NE Atlantic Ocean and the Baltic Sea from OSPAR/ICES/IBTS (ICES 2012). The reference lists of material types (category) and item classes (subcategory) adopted by these two major initiatives are substantially different. MEDITS has nine main categories and 29 subcategories, whereas OSPAR/ICES/IBTS utilises six main categories and 39 subcategories (Galgani et al 2013b). This is particularly relevant because the unambiguous identification of litter items and their attribution to sources are critical for the development of litter input reduction measures and evaluation of their efficiency.

In order to overcome problems of noncomparability of data a Joint list of Litter Categories has been developed in the context of the MSFD, in collaboration with RSCs (Fleet et al 2020). This hierarchical list provides nine litter material categories (artificial polymer materials, cloth/textile, glass/ceramics, metal, paper, processed wood, rubber, food waste, chemicals), and also uses subcategories and different description levels for specific litter types. In addition, the list provides specific item descriptions, including different bottle sizes and uses, and rope diameters such that monitoring data can be analysed in relation to litter management (European Union 2019). Such large-scale monitoring schemes do not fulfil all requirements of scientifically sound quantification. However, there must be tradeoffs due to practicalities in opportunistic sampling and resource efficiency. It is important to acquire the data necessary to assess the efficiency of waste management.

4. Seafloor litter pathways and occurrences

Once in the marine environment, most litter items may quickly spread along the shoreline and offshore before eventually sinking to the seabed (Ebbesmeyer and Ingraham 1994, Aliani *et al* 2003, Tubau *et al* 2015, Gutow *et al* 2018, van Sebille *et al* 2020). This

is especially true for the light portion, mainly made of lightweight plastics (see section 3). Littoral drift currents, general and mesoscale ocean circulation, and high-energy processes like dense shelf water cascading drive offshore transport from coastal areas, leading to basin-scale dispersal (Mordecai *et al* 2011, Cózar *et al* 2014, 2015, Reisser *et al* 2014, Tubau *et al* 2015, van den Beld *et al* 2017, van Sebille *et al* 2020).

Macrolitter dispersal and accumulation depend on object type, composition, density and hydrodynamic behaviour. For instance, heavy bottom trawl fishing gear will remain in position on the ground where it got stuck, lost or was discarded, with rare subsequent mobilisation, if any. Smaller items may also be intercepted by emergent epifauna (Parga Martínez et al 2020). Light litter items, such as some plastics, are characterised by diverse compositions and properties, including specific weight as well as fragmentation and degradation patterns. Those with a density higher than seawater may sink to the bottom directly whereas lower-density plastic may remain suspended for variable periods of time. These lowdensity items can also sink by aggregation, biological action, ballasting, biofouling and hydrodynamic processes (Zettler et al 2013, Kühn et al 2015, de Haan et al 2019, Wieczorek et al 2019, Tekman et al 2020).

Despite the paucity of information, there is an increasing awareness that the seafloor and, in particular, the deep seafloor is a major sink for marine litter (Galgani 2015, Lebreton et al 2019, Egger et al 2020, Kaandorp et al 2020). Seafloor litter occurs in all marine basins, including their most remote regions (Dayton and Robilliard 1971, Woodall et al 2015, Parga Martínez et al 2020, Ryan et al 2020, Kaladharan et al 2020, Selvam et al 2021). Available data show considerable pollution by single-use items, like many plastic objects and beverage cans, and also ALDFG (Galgani et al 2000, Ramirez-Llodra et al 2013, Pham et al 2014, Tubau et al 2015, Woodall et al 2015, Alvito et al 2018, Cau et al 2018, Angiolillo 2019, Pierdomenico et al 2019, Amon et al 2020). Litter has been found in polar and subpolar regions (Dayton and Robilliard 1971, Lenihan et al 1990, Nel and Nel 1999, Schulz et al 2010, Ivar Do Sul et al 2011, Bergmann and Klages 2012, Parga Martínez et al 2020) and also in the deepest ocean parts, such as the Mariana Trench where a plastic bag was filmed at ca. 10 900 m depth (Chiba et al 2018). Deep-water ROV surveys have shown that in some areas litter abundance numerically exceeds that of macrobiota (Tubau et al 2015, Pierdomenico et al 2019) whereas in other areas trawl surveys have found megafaunal biomass to be similar to the total litter weight (Cau et al 2018).

Submarine physiography, geomorphological heterogeneity, and seabed type play a crucial role in the distribution of seafloor litter. This applies to relief-forming features at various scales (Pham *et al* 2013, Bo *et al* 2014, Angiolillo *et al* 2015, Cau *et al* 2017). Some submarine canyons acting as conduits

for dense water masses from the continental shelf to the deep sea (Canals et al 2006, Pusceddu et al 2013, Schlining et al 2013) behave as vectors for low-density marine litter, which then accumulates in the deepest canyon reaches (Tubau et al 2015). More generally, irrespective of their origin, dimension and location, seafloor depressions promote litter accumulation (Galgani et al 2000). Rocky submarine canyons and seamounts are habitats where fishing gear easily becomes entangled (Galgani et al 2018b). An aggravating circumstance is that most modern fishing gears, irrespective of the size and species targeted, can persist in the marine environment for decades to centuries whilst ghost fishing (see section 5) (Kaiser et al 1996, Brown and Macfadyen 2007). Materials such as nylon, a polyamide, and, especially, a new generation of ultra-resistant polymers such as Dyneema, an ultra-high molecular weight polyethylene (Dyneema 2008, Vlasblom 2018; https://usarope.net/why-choose-dyneema-rope-vs-s teel-wire-rope-for-heavy-duty-rigging/) used in fishing gear and other marine applications, are suspected to degrade very slowly where oxygen is scarce and light absent, such as the deep marine environment, even though robust data on degradation rates of synthetic polymers in the natural environment are still lacking (Ward and Reddy 2020). When specific landforms (i.e. canyons and seamounts) occur close to the coastline, they generally become spots for (artisanal) fisheries. This leads to the deployment of longlines, trammel nets, cages, fish aggregation devices and other gear, and their inevitable loss (Lastras et al 2016; Consoli et al 2020b). Also, fishermen deliberately use deep sections of submarine canyons to dump useless fishing gear and other items such as oil drums or ropes, damaging vulnerable habitats (Tubau et al 2015). In turn, large litter items and piles of litter have a strong trapping capability for other litter types, such as plastics, resulting in the formation of 'litter hotspots' (Tubau et al 2015). Man-made structures emerging from the seabed, including wrecks, also favour litter trapping (Brown and Macfadyen 2007, Mordecai et al 2011).

Once on the seabed or in the sub-seabed, litter is subject to a variety of human activities, such as dredging or bottom trawling. These activities may remobilize litter items (secondary dispersal), likely enhancing further degradation and fragmentation. Bottom trawling, for instance, may remobilise lowdensity litter, which is then also subject to burial by sediment flows and resettling sedimentary particles (Tubau et al 2015). Although this has yet to be confirmed, our current knowledge on bottom trawlinginduced deep-water sediment transport is indicative of the potential magnitude of the phenomenon (Puig et al 2012). Also waste-dumping sites, including warfare material, toxic substances, wrecks and other types of anthropogenic material on the seafloor, should be located and mapped for proper accounting and

impact assessment such as habitat alteration or leakage of associated chemicals (e.g. Missiaen and Henriet 2002, Czub *et al* 2018, Bełdowski *et al* 2019). The removal of seafloor litter, a management option currently under debate, needs to be assessed on a caseby-case basis, judging the benefits of cleaning against the damages caused by such interventions, which also have to be safe and cost-effective (Da Ros *et al* 2016, Madricardo *et al* 2020).

5. Interaction of marine biota with seafloor litter

Because of its wide distribution, durability and low biodegradability, marine litter can affect marine life in numerous ways, thus threatening biodiversity and the natural environment (Laist 1987, 1997, Yoshikawa and Asoh 2004, Lee et al 2006, Bo et al 2014). Direct and indirect interactions between marine biota and seafloor litter (figures 4(a)-(d)), such as entanglement, formation of artificial substrata for settling, covering/smothering of biota, transport vector of xenobionts, ingestion as well as pathogenic and toxicological impacts have been recorded from the world's ocean. Wounding, secondary infections, amputation, movement restrictions, impaired predator avoidance, exhaustion, suffocation and reduced foraging ability seriously affect entangled animals (Laist 1997). Charismatic animals such as cetaceans, seals, sea turtles, and marine birds have received most attention by researchers and the media, as they are clearly hindered in their ability to move, feed, and breathe when entangled. On the seafloor, sessile erect invertebrates, such as fragile and long-lived corals and sponges, and motile benthopelagic species likely are most affected by entanglements (Colmenero et al 2017, de Carvalho-souza et al 2018, Galgani et al 2018b). Nearly a third of the specimens of two sponge species in the deep Arctic Ocean had entangled plastic debris in them, which might have effects at the population level (Parga Martínez et al 2020). ALDFG may cause damage to species of conservation concern and to structuring species as well as sensitive habitats for a long time after reaching the bottom (Donohue et al 2001, Yoshikawa and Asoh 2004, Chiappone et al 2005, Bauer et al 2008, Heifetz et al 2009, Orejas et al 2009, Madurell et al 2012, Pham et al 2013, 2014, Bo et al 2014, Fabri et al 2014, Angiolillo et al 2015, Consoli et al 2018). Abrasion due to friction caused by moving or entangled gears on organisms like corals causes a progressive removal of their tissue, making them more vulnerable to parasite or bacterial infections and fouling organisms, eventually leading to the death of colonies (Bavestrello et al 1997, Bo et al 2014, Angiolillo et al 2015, Deidun et al 2015). A recent study in reef areas of the Gulf of Mannar, in southeast India, found that 34% of the corals in contact with debris, mainly made of abandoned fishing nets, suffered from tissue loss, and other 47.56% were fragmented (Patterson Edward et al 2020). Based on skeletal characteristics, morphology and size, colonies can be found with broken branches, entirely removed, crushed or with the soft tissue scraped off the branches, and rarely overgrown completely (Bo et al 2014, Angiolillo 2019). The finding of isolated and damaged or entangled colonies or species usually forming dense populations may indeed be considered an indication of a lost ecosystem (Bo et al 2014, 2015). Derelict traps and nets attract and entrap mobile organisms such as crabs, octopuses and fish that die from stress, injury or starvation, as they cannot escape. The odour of their carcasses in turn attracts further organisms starting a process called ghost fishing (Matsuoka et al 2005, Erzini et al 2008, Kühn et al 2015).

At least 693 marine species are known to interact with marine debris globally (Gall and Thompson 2015), 17% of which are included in the IUCN Red List. Shortly after UNEP and GRID-Arendal (2016) reported that 92 species of invertebrates, 89 of fish, 83 of birds, 38 of mammals and all species of sea turtles suffered wounding or death due to entanglement in marine debris. In a more recent review focusing on shallow and deeper water rocky reef habitats, de Carvalho-souza et al (2018) recorded 418 reef species belonging to various taxa (Porifera, Cnidaria, Platyhelminthes, Mollusca, Annelida, Arthropoda-Crustacea, Echinodermata, Chordata) and more than 36 389 individuals associated with marine litter, also noticing that entanglement and ghost catches by derelict fishing gear represented the main impact on marine biota in these environments. The portal LIT-TERBASE even recorded a total of 2248 taxa (status 2018) that were globally affected by entanglement, ingestion, colonisation and other interactions with litter. Benthic/demersal taxa accounted for 43% of these. Lamb et al (2018) estimated that 11.1 billion plastic items could be entangled in coral reefs across the Asia-Pacific region. Further, a recent review of litter impact on reef systems of the Mediterranean Sea identified 78 impacted taxa (Angiolillo and Fortibuoni 2020).

The most noticeable impacts of litter on softbottom environments are smothering and the introduction of artificial substrata. Litter items such as car tires (figure 4(b)), cans, glass bottles, nets (figure 4(d)), longlines, and bigger objects like bins or wrecks increase habitat heterogeneity as they provide new hard substrata for encrusting and sessile organisms and vagile fauna in environments otherwise dominated by soft sediments (Watters et al 2010, Mordecai et al 2011, Bergmann and Klages 2012, Angiolillo 2019). Derelict nets and longlines are frequently colonised by polychaetes, hydroids, encrusting sponges, tunicates, bryozoans, corals and zoanthids (Fabri et al 2014, Tubau et al 2015, Cau et al 2017). Even if these artificial substrata seem to enhance local diversity, they actually interfere with life on the seabed, altering the natural environment and community structure (figures 4(a)–(d) Saldanha et al 2003, UNEP 2009, Ioakeimidis et al 2015, Gündoğdu et al 2017, Angiolillo 2019). Seafloor waste may also favour the settlement of non-indigenous species (Mordecai et al 2011), which can use litter objects as a transport vehicle for dispersal by bottom currents (Kiessling et al 2015, Kühn et al 2015). Once settled in a new habitat, populations of alien species may grow, subsequently outcompeting resident species (Barnes et al 2009, Kühn et al 2015).

Litter items covering the body surface of emergent epifauna could interfere with filter-feeding, decrease water exchange, respiration, and reproduction (Kühn *et al* 2015). It has been shown that plastic debris smothering corals can lead to shading, damage, anoxic conditions, transfer of adhered toxins and pathogens and thereby providing a foothold for disease (Lamb *et al* 2018). Litter lying on the seafloor hinders biogeochemical exchange processes at the sediment-water interface leading to anoxia and food-deprivation of sediment inhabiting biota and alters benthic community composition (Uneputty and Evans 1997, Mordecai *et al* 2011, Smith 2012, Green *et al* 2015).

A growing number of marine organisms are known to ingest litter of almost all sizes (de Stephanis et al 2013, Wright et al 2013, Kühn et al 2015, Werner et al 2016). Organisms ingest litter deliberately when they mistake it for prey (Cole et al 2011, Wright et al 2013, Romeo et al 2015, 2016), accidentally while they are feeding on other prey (Thompson et al 2004, Van Cauwenberghe et al 2013, Fossi et al 2014), when they are hunting on shoals (Romeo et al 2015, Battaglia et al 2016), or as a result of secondary ingestion (debris already ingested by prey). Seabirds, fish, and copepods are actually attracted to the odour of plastics, probably as a result of infochemicals on litter acquired in the photic zone (Savoca et al 2016, 2017, Procter et al 2019). These processes may also play a role for benthic communities but our hitherto scarce knowledge focuses largely on the ingestion of small sized plastics (e.g. Renzi and Blašković 2020 and references therein), and demersal fish (e.g. Kühn et al 2020 and references therein). Ingested items may be fragmented, compacted and excreted or stored, but in any case they can cause physical and mechanical damage, such as abrasion and obstruction, inflammation and blockage of feeding appendages or filters (Cole et al 2011, de Stephanis et al 2013, Wright et al 2013, Li et al 2016, Pedà et al 2016, Cau et al 2020), or lead to malnutrition and pseudo-satiation resulting in reduced food intake (Kühn et al 2015, Romeo et al 2016). However, crustaceans, for example the Norway lobster Nephrops norvegicus, may be able to shed small plastic debris during moulting (Welden and Cowie 2016). Indigestible debris may accumulate in digestive tracts and affect individual fitness with




Figure 4. Litter interactions with marine life. (a) Lost bottom trawl net lying on bathyal mud at about 500 mwd at Cap de Creus Canyon (Northwestern Mediterranean Sea) with organisms using it as shelter or hideout. The fish is a greater forkbeard (*Phycis blennoides*), the cnidarian a coloured tube anemone (*Cerianthus membranaceus*), and the crustacean a *Bathynectes maravigna*. There is also an unidentified dead fish. The green laser dots are 15 cm apart. Photograph taken with *Liropus II* ROV by GRC Geociències Marines, Universitat de Barcelona, Spain (modified from Tubau *et al* 2015). (b) Car tire collected during MEDITS experimental trawl surveys at 74 m depth, from the northern coast of Sardinia (Central Western Mediterranean Sea). The tire is covered with fouling and encrusting fauna, with the presence of a highly visible squid egg laying (*Loligo* spp.), and also the Porifera *Clathria* spp. and the bryozoan *Miriapora truncata*. Photograph by Università di Cagliari, Italy. (c) Brittlestar (*Ophiura* sp.) and glove in a soft bottom covered up by these organisms at 502 mwd off Miyagi prefecture, in the Pacific Ocean, east of Japan. Photograph taken with *Hyper-Dolphin* ROV by JAMSTEC, Japan. (d) Yellow gorgonian *Eunicella cavolini* colonies entangled by lost ropes and net on the seafloor at Gulf of Naples (Mediterranean Sea) at 150 m depth. Photograph taken with *Pollux* ROV by ISPRA, Italy. All scale bars are 15 cm.

consequences for reproduction and survival (Kühn et al 2015). This could have more pronounced effects on deep-sea biota, which often inhabit food-limited environments.

Marine litter may also represent a direct and indirect vehicle for the introduction and release of chemical substances into the marine environment and the organisms inhabiting it. The degradation of metals, paints, plastics and other materials can result in the release of toxic chemicals (UN 2013). Some xenobiotics, such as persistent organic pollutants, heavy metals, radioactive substances, pesticides, herbicides, and pharmaceuticals are resistant to degradation and deep waters and sediments have been suggested as the final sink for such pollutants with long term consequences on environmental health (Ramirez-Llodra et al 2011, Salvadó et al 2013, Jamieson et al 2017). These chemicals could become available to organisms (Rochman et al 2014), enter cells and cause sub-lethal and chronic effects (Teuten et al 2009). Transfer of pollutants from ingested plastic debris to benthic biota has been recently demonstrated for the clam Scrobicularia plana, the amphipod Talitrus saltator, N. norvegicus, and the coral Stylophora pistillata (Devriese et al 2017, O'Donovan et al 2018, Scopetani et al 2018, Aminot et al 2020). Moreover, they can enter food webs and potentially lead to bioaccumulation and biomagnification of toxins, although

this is still under debate (Koelmans et al 2016, Saley et al 2019).

Overall, the available data show different interactions and effects according to the characteristics of the seabed, associated organisms and the observational methods applied (figures 4(a)–(d)). Existing records provide an indication of relative sampling effort in different marine regions rather than an accurate view of the number of affected species and their exposure to marine litter, with the vast majority of records coming from the Pacific and Atlantic oceans, and the Western Mediterranean Sea (de Carvalho-souza et al 2018). The extent of litter effects on deep-sea habitats and their fauna is still poorly known, despite a growing number of studies in the last decade have shed some light on this issue (Ramirez-Llodra et al 2013, de Carvalho-souza et al 2018, Angiolillo 2019) (figure 2). This also highlights the need for a standard methodology for assessments of litter-habitat-wildlife interactions and impacts to compare data across different locations and time.

6. Methods of seafloor litter monitoring

Unlike beach litter, which is readily accessible, and floating litter, which can be identified and monitored by simple and low-cost methods (Gutow *et al* 2018), the quantification of seafloor litter comes with a range

of technical challenges, which rise with increasing water depth and remoteness of the study area.

Methodologies for the quantification of seafloor litter can be divided into those involving the collection of litter and those relying on *in situ* observations, either directly by humans or by using cameras mounted on a variety of platforms. Furthermore, different methodologies are required for shallow-water and deep-sea research.

In this section we describe and discuss the three main methodologies for seafloor litter assessments, data formats and management issues and end with a discussion of current and future possibilities and limitations to be overcome by model projections (see section 7). We critically consider achievements to date and the state-of-the-art technology for each main methodology, identify needs and propose steps for further progress, and try to anticipate what the future will bring in that field.

6.1. Shallow-water surveys

In shallow waters, SCUBA divers or snorkelers can make direct observations or conduct still image or video transects using weighted lines or by moving directly between waypoints. These surveys can cover small areas of seafloor in great detail, potentially focusing on accumulations of litter in hydrodynamic traps associated with seafloor unevenness, such as rocky outcrops or coral reefs (Katsanevakis and Katsarou 2004, Bauer et al 2008, Abu-Hilal and Al-Najjar 2009). They enable direct observation of litter-biota interactions (Katsanevakis and Katsarou 2004, Kipson et al 2015, Sheehan et al 2017, Nunes et al 2018, Patterson Edward et al 2020), collection of physical samples for inspection (Sheehan et al 2017), manipulation experiments (Parrish and Kazama 1992, Katsanevakis et al 2007, Baeta et al 2009) and spontaneous adaptation of surveys if interesting processes or features are observed as well as the involvement of citizen scientists (Bauer-Civiello et al 2018; Consoli et al 2020a). However, the depth and area that can be covered by such surveys are limited by air supply, field conditions (water turbidity, temperature) and safety considerations. The typical maximum depth of such surveys is 20-40 m and quantities recorded ranged from 11.0 to 24.2 items km⁻² in the North Sea and 3.1-10.4 items km^{−2} in the Baltic Sea (Kammann *et al* 2018). The integration of litter observation as additional parameter in on-going surveys for other purposes, such as biodiversity assessments, may provide cost-effective monitoring. As on the deeper seafloor, TUCs and (mini-)ROVs or underwater drones can be employed, with the advantage that these can be low cost platforms and vehicles with a limited depth rating. ROVs and TUCs are touched upon in more detail in section 6.3.1.

6.2. Trawl surveys: outcomes, strengths and weaknesses

Numerous studies on the distribution and composition of seafloor litter have made use of standardised trawl surveys designed for large-scale fish stock assessments (figure 4(b)). Many European countries record litter items in catches as part of other environmental monitoring activities, e.g. the ICES IBTS (Moriarty et al 2016) and the MEDITS (Bertrand et al 2002a, Fiorentino et al 2013). For MEDITS, a common protocol in line with the requirements of the MSFD was established in 2013 for the voluntary collection marine litter data (Fiorentino et al 2013). Therefore, systematic litter data collection from bottom trawling monitoring is rather recent, especially when compared to bottom fishing records (Kirby 2004, Thurstan et al 2010, Sampson 2011) or even some monitoring efforts on the status of specific benthic habitats (Ardizzone et al 2006).

While early studies of marine litter were mostly snapshots of occurrence on the seafloor (Jewett 1976, Feder et al 1978, Bingel et al 1987, June 1990, Galil et al 1995), systematic spatially distributed investigations using trawls, which allowed the determination of sources and accumulation were first published in 2000 (Galgani et al 2000, Moore and Allen 2000). Driven by the cost-efficiency of on-going trawl programs, standardised monitoring protocols have therefore produced time series allowing trend analyses for the last \sim 20 years (Schulz *et al* 2015, Maes *et al* 2018) and have helped to identify seafloor litter sources not only generically but also in terms of geographically defined source regions (Wei et al 2012, Ramirez-Llodra et al 2013, Ioakeimidis et al 2015, Neves et al 2015, Lopez-Lopez et al 2017, García-Rivera et al 2017, 2018, Kammann et al 2018, Urban-Malinga et al 2018). Inspection of the physical samples caught in the nets enables source allocations in some cases. Litter densities reported from trawl surveys range from 50 to 289 items km^{-2} on the French continental shelf and canyons of the Mediterranean Sea (Gerigny et al 2019), to 2840 items km^{-2} in the northern Gulf of Mexico and 0-1835 items km⁻² in the North and Irish seas (Maes et al 2018).

Despite all the progress reported above, some issues in trawl surveys remain. For instance, some litter, especially that which is low-density could easily be transported from one location to another by the action of bottom currents or bottom fishing gear, leading to highly dynamic scenarios. The use of trawls originally designed for fish stock assessments likely underestimates the total litter abundance and distorts these data, as small items can pass through the net mesh (Watters *et al* 2010). In addition, bottom trawls are not always in constant contact with the seabed and can get temporarily stuck on bottom features and also stay on the seafloor for some time prior to recovery.

Therefore, trawls are considered semi quantitative sampling gears for benthos (Eleftheriou and Moore 2005), which should also apply to litter assessments. Acoustic devices can improve the accuracy of area swept estimates, helping to measure sampling effort.

Another aspect is that trawl surveys cannot be used in several areas due to the risk of catching and bringing up unexploded munition dumped during and after wars in years 1918-80. Globally, it is estimated that around 1 Mt of chemical weapons lie on the ocean floor (Curry 2016) and these pose another risk both for marine and human life (Greenberg et al 2015). Regionally, e.g. in the North Sea and Baltic Sea, the amount of conventional and chemical munitions is estimated to 1.3 millions and 385 000 tons, respectively (Bełdowski et al 2019). Although dropped bombs, grenades, torpedoes, land mines and other ammunition types are now widely distributed across the seafloor (Bełdowski et al 2016), specific dumpsites are generally known and can be avoided (Szarejko and Namieśnik 2009, OSPAR Commission 2010, Noack 2018, Mietkiewicz 2020). Thus in unexplored depths of known war regions visual (and acoustic) surveys should be the first option.

A wide range of types of trawling gears have been used to sample seabed litter (table 1) and it is also well established that different gear types have a different catch efficiency and sample areas (Fiorentini *et al* 1999, Bertrand *et al* 2002b, Kammann *et al* 2018). EMODnet Chemistry registered 13 different types of trawling gears used for data collection (www.emodnet-chemistry.eu/welcome), whereas ICES describes 52 bottom-touching gear types (https://vocab.ices.dk/?ref=2) (table 1). These different gears were designed to be efficient to survey different components of marine life and ground types (e.g. muddy, sandy or rocky beds, shallower or deeper).

The high diversity of gear types used among regions, programs and studies seriously hampers cross comparisons of litter quantity based on data obtained opportunistically from such programs. For instance, figures 5 and 6 illustrate how different countries in Europe have used different gears across their fleet for the 2006–2019 period, and which gears are used in different geographical areas, respectively. In order to standardise this method, MEDITS promotes the use of a newly designed single trawling gear, GOC 73, in all surveys (https://cobmedits2012.wordpress.com/goc-73/).

Although trawl-based litter data could be reported as items km⁻², g km⁻², items haul⁻¹ or g haul⁻¹, litter quantities are usually referred to in terms of haul or hour. This further renders comparisons between studies difficult. Commonly, weight is only provided when there are many small pieces too numerous to count (figures 7(a)–(d)). How to deal with outliers (Fleet *et al* 2020) and identifying the geostatistical

methods best suited to the observed frequency distributions are further questions of crucial importance. Recent studies stepped forward to model-based predictions of seafloor litter densities using trawl data (Lopez-Lopez et al 2017, Gutow et al 2018). Such approaches can be regarded as advantageous low-cost methods to identify litter hotspots and locations representative of the background situation, however these have to be groundtruthed and monitored on a long-term basis in order to produce time series of seafloor litter and enable trend analyses. Furthermore, the disturbance of seafloor habitats by trawling is often considerable and therefore trawling to monitor and survey litter must deserve appropriate consideration.

Some of the limitations of trawl surveys are difficult to overcome (e.g. the changing nature of the seafloor, the low-catchability of highly mobile lightweight litter) but there are many improvements that, if implemented, would lead to more robust datasets. They range from agreeing on using specific litter-catching gear following calibration tests; applying standardised protocols when trawling for litter, and also when counting, weighing and classifying litter catches; and reporting conventions. ICES (2011, 2012) did develop standardised monitoring protocols of bottom trawl surveys for the North and Baltic seas, and for the North-East Atlantic, which have been used since 2011, however trawl gear differs between marine regions, because of different substrate types and fish stocks. Most importantly, the use of seafloor nonploughing gear vs. ploughing gear deserves attention. Dederer and Schulz (2016) found significant differences in the catchability of benthic litter when comparing beam trawls, otter trawls and non-ploughing fishing gear used for cod. In Europe at least, this issue can be considered only in a top-down directive, possibly as a detailed protocol for Descriptor 10 (marine litter) of the MSFD. Clearly, method harmonisation should be given urgent prioritisation.

6.3. Visual surveys: outcomes, strengths and weaknesses

Significant advances in underwater image technology have provided new opportunities to observe and study the marine environment in a wide range of research disciplines, from geology to animal behaviour at different spatial and temporal scales (Durden *et al* 2017, Parga Martínez *et al* 2020) and for habitat mapping programmes (Bo *et al* 2011, Buhl-Mortensen and Buhl-Mortensen 2017). Seafloor imagery is increasingly being used to study the abundance and distribution of debris on the seafloor as well as its interactions with marine organisms (figures 4(a), (c) and (d), and figures 8(a)–(d)) (see section 5).

There are strengths and weaknesses in using image-based systems for litter quantification.

Table 1. Gears used in IBTSs as identified by ICES (left column, https://vocab.ices.dk/?ref=2) and those in the EMODnet database (right column, www.emodnet-chemistry.eu/welcome). The overall design, mesh size and operational/technical details for each gear type could influence litter catchability. Most acronyms are spelt out in the corresponding row. Other acronyms are: GOC; GOV; SOV, from Soviet, only used by the Russian Federation between 1976 and 1982 in the NS-IBTS survey; TV; TVL; TVM; TVS. See also the list of acronyms at the end of the paper.

1 2 3 4 5 6 7 8 9 10 11 12 13 14 15 16 17 18 19 20 21 22 23 24	AAL—Bottom trawl net Aalhopser ABD—Aberdeen 18 ft trawl BAK—Baka trawl BMT—Beam trawl BOT—Bottom trawl BOX—Boris 'Goshawk' box trawl BT2—Beam trawl 2 m BT3—Beam trawl 3 m BT4—Beam trawl 4 m BT4A—4 m beam trawl, aft BT4AI—4 m beam trawl, aft -in Irish Sea q3 BTS BT4P—4 m beam trawl, port BT4S—4 m beam trawl, starboard BT6—Beam trawl 6 m BT7—7 m beam trawl BT8—8 m beam trawl CAR—Bottom trawl FGAV019	Baka trawl Beam trawl Bottom trawl 4 m beam trawl, aft 4 m beam trawl, aft
3 4 5 6 7 8 9 10 11 12 13 14 15 16 17 18 19 20 21 22 23 24	BAK—Baka trawl BMT—Beam trawl BOT—Bottom trawl BOX—Boris 'Goshawk' box trawl BT2—Beam trawl 2 m BT3—Beam trawl 3 m BT4—Beam trawl 4 m BT4A—4 m beam trawl, aft BT4AI—4 m beam trawl, aft BT4P—4 m beam trawl, port BT4S—4 m beam trawl, starboard BT6—Beam trawl 6 m BT7—7 m beam trawl BT8—8 m beam trawl	Beam trawl Bottom trawl 4 m beam trawl, aft 4 m beam trawl, aft
4 5 6 7 8 9 10 11 12 13 14 15 16 17 18 19 20 21 22 23 24	BMT—Beam trawl BOT—Bottom trawl BOX—Boris 'Goshawk' box trawl BT2—Beam trawl 2 m BT3—Beam trawl 3 m BT4—Beam trawl 4 m BT4A—4 m beam trawl, aft BT4AI—4 m beam trawl, aft BT4P—4 m beam trawl, port BT4S—4 m beam trawl, starboard BT6—Beam trawl 6 m BT7—7 m beam trawl BT8—8 m beam trawl	Beam trawl Bottom trawl 4 m beam trawl, aft 4 m beam trawl, aft
5 6 7 8 9 10 11 12 13 14 15 16 17 18 19 20 21 22 23 24	BOT—Bottom trawl BOX—Boris 'Goshawk' box trawl BT2—Beam trawl 2 m BT3—Beam trawl 3 m BT4—Beam trawl 4 m BT4A—4 m beam trawl, aft BT4AI—4 m beam trawl, aft -in Irish Sea q3 BTS BT4P—4 m beam trawl, port BT4S—4 m beam trawl, starboard BT6—Beam trawl 6 m BT7—7 m beam trawl BT8—8 m beam trawl	Bottom trawl 4 m beam trawl, aft 4 m beam trawl, aft
6 7 8 9 10 11 12 13 14 15 16 17 18 19 20 21 22 23 24	BOX—Boris 'Goshawk' box trawl BT2—Beam trawl 2 m BT3—Beam trawl 3 m BT4—Beam trawl 4 m BT4A—4 m beam trawl, aft BT4AI—4 m beam trawl, aft -in Irish Sea q3 BTS BT4P—4 m beam trawl, port BT4S—4 m beam trawl, starboard BT6—Beam trawl 6 m BT7—7 m beam trawl BT8—8 m beam trawl	- - - 4 m beam trawl, aft 4 m beam trawl, aft—in Irish Sea q3 BTS - -
7 8 9 10 11 12 13 14 15 16 17 18 19 20 21 22 23 24	BT2—Beam trawl 2 m BT3—Beam trawl 3 m BT4—Beam trawl 4 m BT4A—4 m beam trawl, aft BT4AI—4 m beam trawl, aft -in Irish Sea q3 BTS BT4P—4 m beam trawl, port BT4S—4 m beam trawl, starboard BT6—Beam trawl 6 m BT7—7 m beam trawl BT8—8 m beam trawl	4 m beam trawl, aft—in Irish Sea q3 BTS - -
8 9 10 11 12 13 14 15 16 17 18 19 20 21 22 23 24	BT3—Beam trawl 3 m BT4—Beam trawl 4 m BT4A—4 m beam trawl, aft BT4AI—4 m beam trawl, aft -in Irish Sea q3 BTS BT4P—4 m beam trawl, port BT4S—4 m beam trawl, starboard BT6—Beam trawl 6 m BT7—7 m beam trawl BT8—8 m beam trawl	4 m beam trawl, aft—in Irish Sea q3 BTS - -
9 10 11 12 13 14 15 16 17 18 19 20 21 22 23 24	BT4—Beam trawl 4 m BT4A—4 m beam trawl, aft BT4AI—4 m beam trawl, aft -in Irish Sea q3 BTS BT4P—4 m beam trawl, port BT4S—4 m beam trawl, starboard BT6—Beam trawl 6 m BT7—7 m beam trawl BT8—8 m beam trawl	4 m beam trawl, aft—in Irish Sea q3 BTS - -
10 11 12 13 14 15 16 17 18 19 20 21 22 23 24	BT4A—4 m beam trawl, aft BT4AI—4 m beam trawl, aft -in Irish Sea q3 BTS BT4P—4 m beam trawl, port BT4S—4 m beam trawl, starboard BT6—Beam trawl 6 m BT7—7 m beam trawl BT8—8 m beam trawl	4 m beam trawl, aft—in Irish Sea q3 BTS - -
11 12 13 14 15 16 17 18 19 20 21 22 23 24	BT4AI—4 m beam trawl, aft -in Irish Sea q3 BTS BT4P—4 m beam trawl, port BT4S—4 m beam trawl, starboard BT6—Beam trawl 6 m BT7—7 m beam trawl BT8—8 m beam trawl	4 m beam trawl, aft—in Irish Sea q3 BTS - -
12 13 14 15 16 17 18 19 20 21 22 23 24	BT4P—4 m beam trawl, port BT4S—4 m beam trawl, starboard BT6—Beam trawl 6 m BT7—7 m beam trawl BT8—8 m beam trawl	- - -
13 14 15 16 17 18 19 20 21 22 23 24	BT4P—4 m beam trawl, port BT4S—4 m beam trawl, starboard BT6—Beam trawl 6 m BT7—7 m beam trawl BT8—8 m beam trawl	
14 15 16 17 18 19 20 21 22 23 24	BT6—Beam trawl 6 m BT7—7 m beam trawl BT8—8 m beam trawl	- - 7 m boom travil
15 16 17 18 19 20 21 22 23 24	BT7—7 m beam trawl BT8—8 m beam trawl	7 m beam travel
16 17 18 19 20 21 22 23 24	BT8—8 m beam trawl	7 m boom travel
17 18 19 20 21 22 23 24		7 m beam trawl
18 19 20 21 22 23 24	CAR—Bottom trawl FGAV019	8 m beam trawl
19 20 21 22 23 24	CHIC DOTTOM Hawri GHV 017	_
20 21 22 23 24	CHP—Cod hopper	
21 22 23 24	COM—Commercial trawl with sprat bag	_
22 23 24	DBT—Danish bottom trawl	_
23 24	DT—Russian bottom trawl	_
24	ESB—Estonian small bottom trawl	_
	GOS—GOV small	_
	GOV—GOV trawl	GOV trawl
25	GRT—Granton (otter) trawl	_
26	H12—Herring bottom trawl 120 feet	_
27	H18—Herring bottom trawl 180 feet	=
28	H20—Herring ground trawl (HG20/25)	=
29	HAK—Hake-4 m (bottom trawl)	=
30	HOV—High opening bottom trawl	=
31	HT—Herring bottom trawl	_
32	INT—Industrial trawl	=
33	JDT—Jackson trawl, modified otter trawl	_
34	LBT—Latvian bottom trawl	_
35	LCT—Lithuanian cod trawl	_
36	NCT—Norwegian Campell trawl 1800/96	Norwegian Campell trawl 1800/96
37	P20—Herring bottom trawl (P20/25)	_
38	PAR—Pair trawl	_
39	PHT—Portuguese high headline trawl	_
40	PORB—Porcupine baka	Porcupine baka
41	RAPIA—Modified beam trawl with a rigid mouth	-
42	ROT—Rock hopper otter trawl	_
43	SON—Sonderborg trawl	_
44	SOV—SOV-NET	_
45	TV-3—Bottom trawl TV-3 930#	_
46	TVL—Large TV trawl	Large TV trawl
47	TVM—Bottom trawl TV-3-280 x 80	_
48	TVS—Small TV trawl	Small TV trawl
49	US4—US 4 Seam 3 Bridle	
50	VIN—Vinge trawl	
50 51		
52	W2A_Western IIA (otter trawl)	-
34	W2A—Western IIA (otter trawl) Y36—Yankee #36 (bottom trawl)	

Advantages depend on the specifications of the platform used, are that *in situ* imagery can be obtained from all depths and landscapes, including those that are not accessible to bottom trawls, together with the capability to obtain precise geo-referencing of each litter item. In addition, these methods allow small-scale observations, which are important, for example, to identify litter-biota interactions

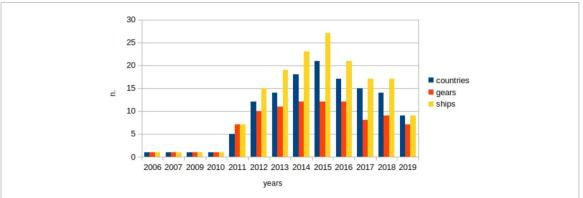


Figure 5. Number of countries, gears and ships reporting data on seafloor litter in Europe from 2006 to 2019. Countries include Belgium, Croatia, Denmark, Estonia, France, Germany, Greece, Ireland, Italy, Latvia, Lithuania, Montenegro, Norway, Poland, Portugal, Romania, Slovenia, Spain, Sweden, The Netherlands, United Kingdom (England) and United Kingdom (Scotland). Data for 2019 are still incomplete (worked out from www.emodnet-chemistry.eu).

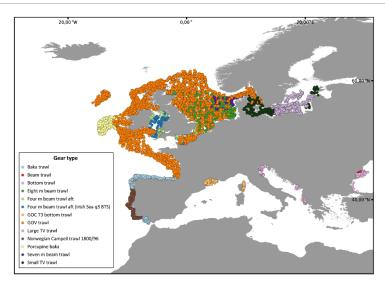


Figure 6. Geographical distribution of operations of different trawling gears providing data on seafloor litter in Europe during the 2006–2019 period (modified from www.emodnet-chemistry.eu).

(figures 4(a), (c) and (d)) (Mordecai et al 2011, Parga Martínez et al 2020) and accumulation areas (figures 8(a), (b)) (Tubau et al 2015). Furthermore, if properly operated, image-based systems are harmless to benthic organisms.

Two potentially significant disadvantages of the image-based approach to seafloor litter quantification are, first, that the minimum size of litter that can be identified depends on the resolution achievable by the cameras and, second, that only seabed-exposed litter can be observed (figure 8). Items covered by sediments, or entrained within seagrasses, coral reefs or fine-scale rocky structures cannot be detected. Physically sampling and bringing litter items for onboard examination also is severely limited, as it represents additional operations that are potentially complex (e.g. to minimise entanglement of the camera platform) and volume-limited for most platforms and strategies used for video surveys. One way of partially minimising this limitation is placing litter samples within seabed lift boxes that are

subsequently released to the sea surface for final recovery.

On a general level, seafloor-imaging surveys may easily underestimate litter items, especially when a significant proportion of them are buried, blended within accumulations of litter formed by mixtures of land- and marine-sourced litter items and natural debris 'hotspots' (Tubau *et al* 2015). In addition, some objects could be hardly identified by conventional imagery, e.g. white fragments, which may easily be confused with shell fragments.

6.3.1. Platforms for image acquisition of marine litter 6.3.1.1. Remotely operated vehicles (ROVs)

Early on, ROVs used for science were often workclass, industry vehicles that were retrofitted for scientific purposes (Dawe *et al* 1998). Institutions such as IFREMER in France, JAMSTEC in Japan, and MBARI and WHOI in the USA, were the first ocean research organisations to design and develop purpose-built scientific ROVs (Newman



Figure 7. Trawling for litter. (a), (b) and (c) Massive litter catch after a 20 min tow at about 60 mwd in 2019 off the northern coast of Catalonia, Spain. Note the large disproportion in between litter and fish in (a). A large part of the litter catch consisted of cleansing wipes and sanitary towels followed by plastics and textiles as shown in (b) and (c). Photographs by GRC Geociències Marines, Universitat de Barcelona, Spain. (d) Seafloor litter caught in 1995 after a 15 min tow, at 40 mwd off the city of Marseille, France. Abundant plastic items appear mixed with vegetal fragments and fish. Recent surveys (Gerigny *et al* 2019) have shown that densities in the area have not changed for the last 25 years. Photograph by IFREMER, France. All scale bars are 30 cm.



Figure 8. Seafloor litter images obtained with ROV or HOV in a variety of submarine settings. (a) Accumulation of natural and artificial debris, including ropes and plastic fragments, on a large fine mesh net lying on the seafloor at 497 mwd in the Pacific Ocean off eastern Japan. Natural debris mainly consist of whitish sea urchin carcasses. Sea stars, sea anemones, gastropods, a swimming shark and other non-identified organisms can also be observed. Photograph taken with *Hyper-Dolphin* ROV by JAMSTEC, Japan. (b) Accumulation of plastic items at 715 mwd in La Fonera Canyon floor (Northwestern Mediterranean Sea) including plastic fragments in different stages of degradation, a water bottle and a supermarket basket on a *Brissopsis lyrifera* sea urchin field. Photograph taken with *Liropus II* ROV by GRC Geociències Marines, Universitat de Barcelona, Spain (modified from Tubau *et al* 2015). (c) Solitary plastic bag on the bottom of the Calypso Deep, the deepest place of the Mediterranean Sea, found at 5109 mwd in 2020. Photograph taken with *Limiting Factor* DSV HOV, courtesy of Caladan Oceanics. (d) Large metal barrel found at 1545 mwd in the floor of Cap de Creus Canyon, where a *Munida tenuimana* shelters. Photograph taken with *Liropus II* ROV by GRC Geociències Marines, Universitat de Barcelona, Spain (modified from Tubau *et al* 2015). All scale bars are 15 cm.

and Robison 1992). The early development of scientific ROVs led to many usage standards that are still fundamental today (Newman and Robison

1992, Chaffey *et al* 1993, Newman and Stakes 1994). While technologies have changed and retrofitting commercial ROVs is once again in fashion,

several key concepts have stood the test of time, including:

- Cameras and lighting capabilities offering high image resolution and scene visualisation. Several cameras are used to provide scientists and ROV pilots multiple views of the scene surrounding the ROV.
- Variety of core sensors that include at the very least position, depth, temperature, salinity and oxygen and the ability to host more sensors.
- Video, still imaging, and data logging systems are time-synced so that data logged from sensors and imagery are continuously correlated.
- Universally adopted sampling devices (i.e. push cores, detritus samplers, suction pumps).

ROVs have proven useful in detecting litter occurrences, types and arrangements, and patterns of depth and areal distribution (Miyake et al 2011, Ramirez-Llodra et al 2011, Schlining et al 2013, Pham et al 2014, Ioakeimidis et al 2015, Tubau et al 2015). In addition, ROVs have been utilized to sample microplastics in deep-sea sediments and observe mechanisms for their transport into the deep ocean (Van Cauwenberghe et al 2013, Woodall et al 2014, Katija et al 2017). ROVs offer many of the same opportunities for litter observation (figures 4(a), (c) and (d) and 8(a), (b) and (d)) as HOVs (see further down) but have additional advantages including extended bottom time, lower costs, less health and safety considerations, improved in situ visualisation of the environment, and the ability of the entire science team to participate at once, in real time, even from onshore via telepresence. This is why, currently, ROVs are the most widely used platforms for seafloor litter monitoring at depths beyond those reachable by SCUBA diving. ROV-based surveys provided litter density estimates ranging between 1200 and 7100 items km⁻² off the Ryukyu Islands, NW Pacific Ocean (Shimanaga and Yanagi 2016), 1100 items km^{-2} in Portuguese submarine canyons (Mordecai et al 2011), and 8090-15 057 items km⁻² in deep submarine canyons of the NW Mediterranean Sea (Tubau et al 2015). But the highest densities ever reported in the global ocean are the 121 000–1.3 million items km⁻² found in Messina Strait submarine canyons in between the southern tip of the Italian Peninsula and Sicily (Pierdomenico et al 2019). Quantities are often presented as number of items km⁻¹ (i.e. along track), which makes comparison with data presented as number of items km⁻² difficult (Pham et al 2014). In addition, the width of the observations is sometimes not indicated and therefore comparison with other studies becomes difficult.

In addition to large-scale surveys, ROVs can be used to assess litter–fauna interactions (see section 5), for manipulated field experiments, and, through combination of data with parameters measured by

other sensors (e.g. current velocity), deduce processes underlying litter abundance. The longer-term fate and integrity of litter on the seafloor can also be studied via repeated visits of litter items (Carr 1988). The collection of physical samples via suction devices enables inspection and source determination as well as assessment of degradation and fouling processes (Taylor *et al* 2014; Meyer-Kaiser *et al* 2019).

A drawback of using work-class ROVs for such survey work, however, is that they often require large control rooms, special winches, and large teams comprising engineers and several pilots per shift. This is a particular concern for ROV work on small research vessels. Luckily, modular designs and semi-automated tasks have allowed reducing otherwise large operating teams to a minimum (e.g. www.argomaris.com/tecno_en.html).

For obtaining quantitative estimates of the abundance of seafloor litter, ROVs are typically equipped with lasers (figure 4(a)). Paired cameramounted lasers with a known distance between them are regularly used to estimate transect width. Also the size and shape of objects that pass between the lasers with an orientation perpendicular to the camera can be measured accurately (Davis and Tusting 1991, Dunlop et al 2015). Then image processing can be applied to detect the laser points and calculate the pixel-to-cm ratio (Schoening et al 2015). By using a 4 or 3 point laser system, accurate size and area measurements can be made throughout the field of view and a perspective grid can be generated and superimposed over the image (Davis and Tusting 1991). Alternatively, calibrated stereo camera systems can be used to provide accurate length and volume calculations throughout the visual field, without regard to orientation of the objects to the camera (Dunlop et al 2015, Boutros et al 2015). Stereo camera systems may be particularly useful in areas with highly uneven terrain where vehicle positioning is often suboptimal.

Quantitative data can be collected using video transects or still images from ROVs. In video transects the area surveyed can be calculated with known or estimated transect widths (field of view) and lengths via transect start/end latitude and longitude (Barry and Baxter 1993, Adams et al 1995, Lundsten et al 2009, Kuhnz et al 2014). Again, the type of ROV determines the availability and accuracy of navigational data. Some ROVs do not provide this information and scientists are forced to use the ship's position for ROV transect start and end locations, which reduces the accuracy of transect length measurements as ROVs usually move off the theoretical track. Other ROVs, such as MBARI's ROVs Doc Ricketts and Ventana provide very accurate navigation from USBL sampled at 2 s intervals. Likewise, many ROVs cannot hold constant altitude, speed and camera focus, and these limitations affect the quality of the quantitative data that is collected. More advanced ROVs will have automated precision navigation capabilities.

Motion blur, an artefact of poor camera quality, lighting and vehicle speed, also affects the ability to use the video data for quantitative analysis of seafloor litter. Photographs from still image cameras or video frame grabs can also be used as pseudo-quadrats if the area of the image can be calculated by using a calibrated laser system (see above), a pair of calibrated laser lines (Dias *et al* 2015), or by using camera altitude above the seafloor and logged camera parameters (Durden *et al* 2016). Barry and Baxter (1993) and Durden *et al* (2016) discuss methodologies for assessing ROV's capability and developing ideal sampling strategies for acquiring ecological data that are of similar relevance for quantifying seafloor litter data.

6.3.1.2. Autonomous underwater vehicles (AUVs)

The past two decades have seen a steady increase in the use of AUVs in a variety of ocean studies, including physical oceanography, ocean chemistry, collecting high-resolution midwater video transects, and high-resolution seafloor mapping and imaging (Caress and Kirkwood 2001, Kirkwood et al 2001, Caress et al 2008, Chadwick et al 2010, Harvey et al 2012, Pennington et al 2016, White et al 2016, Clague et al 2017, Robison et al 2017), including searching for seafloor litter as illustrated by Ruhl (2013) in the Porcupine Abyssal Plain. In general, AUVs can reduce survey costs by lowering the number of support staff required and increase survey times, with the ability to be deployed from small, cost effective support ships. AUVs are pre-programmed to collect data for given sets of spatio-temporal parameters. For example, MBARI uses Dorado (Sibenac et al 2002) AUVs to collect 1 m resolution multibeam sonar data with mission durations of up to 18 h. Most AUVs are outfitted with forward-looking sonars that allow for detection and avoidance of approaching obstacles (Martin et al 2013). Using downward or oblique facing cameras and strobe packages, AUVs can take overlapping images of the seafloor at set intervals matched with vehicle speed such that complete photographic coverage of a swath of seafloor can be achieved (Singh et al 2004a, Martin et al 2013). These images can then be used individually as pseudo-quadrats, or with photogrammetry software to render georeferenced 3D reconstructions and mosaics of the seafloor (Williams et al 2010, Dunlop et al 2015, Durden et al 2016). AUVs can operate in the most extreme environments, including great depths and even under polar ice (Kunz et al 2008, Wulff et al 2016). For all the advantages of AUVs, at least one drawback is the lack of real-time monitoring. When errors occur with data collection, it is often not noticed until a mission is completed and the data have been reviewed that a failure becomes

Key components for successful collection of image data using AUVs include slow and constant vehicle speed, low altitude survey capabilities (2–5 m above the seabed), a high-resolution camera and lighting system that can illuminate the seafloor, and video or still cameras that capture images in relatively rapid succession, especially if seafloor mosaics are desired as these require \sim 50% overlap per frame (Singh *et al* 2004a). Like ROVs, AUVs are outfitted with a variety of sensors that track and log location, depth, altitude, oxygen concentration, temperature and other parameters (Singh et al 2004b). Likewise, imagery, whether still or video, should be time-synced so that for each image/video frame, sensor data can be correlated. Stereo imaging AUVs have also been developed to survey benthic communities down to 800 m water depth (Williams et al 2010, Ling et al 2016). As mentioned for ROVs, calibrated stereo images can improve the accuracy of measured objects, calculated volumes, and the area of the visual field photographed (Dunlop et al 2015, Boutros et al 2015, Durden et al

6.3.1.3. Human occupied vehicles (HOVs)

Guided imaging of seafloor litter can be made by HOVs (Galgani et al 1996, Debrot et al 2014, Rodríguez and Pham 2017, Chiba et al 2018), which have also been employed to locate derelict fishing gear (Sutherland 1983, Carr and Cooper 1987, Stevens et al 2000). Litter quantities of 2700 items km⁻² and 26 items km⁻¹ were detected off the ABC Islands in the Dutch Caribbean (Debrot et al 2014) and in the Faial-Pico Passage, Azores Archipelago (Rodríguez and Pham 2017), respectively. As deep seafloor exploration platforms, HOVs seem to have lost the race with ROVs and AUVs because of a number of reasons, of which a major one is avoiding risks for humans. Like other platforms, HOVs are limited to an operational depth defined by their constructional characteristics, but they are also limited in bottom time. Submersibles can be used to carry out vertical or oblique video transects of the seafloor, with litter items logged after each transect. These tend to be limited to a few hundred metres length. HOVs can be paused during a given transect and cameras focused and/or vehicle position modified to best image pieces of litter, or to observe the interactions between litter and organisms in detail (see section 5). HOV-supported imagery could be pivotal in determining the state and local impacts of litter accumulations or ghost fishing (Carr and Cooper 1987), although risk of entanglement for the HOV is of paramount concern. Additionally, the repositioning capability of HOVs can provide different viewing angles allowing investigating specific situations in more detail than from vertically facing cameras on some other platforms. For instance, litter within areas of complex seafloor topography or litter interactions with organisms often are more easily spotted from HOVs than from other platforms (figure 8(c)).

6.3.1.4. Towed underwater cameras (TUCs)

TUCs are another method for imaging seafloor litter. They are diverse in construction, but the majority of systems in operation take video and/or still images of the seafloor below and astern of the survey ship, and can operate for unlimited periods of time, receiving power and transferring the collected data via the winch cable in real time. Simple, easy to use and not requiring a large team to operate, towed cameras can collect extended swathes of data easily and have been used to obtain data on seafloor litter in a variety of settings (Schulz et al 2010, van den Beld et al 2017, Buhl-Mortensen and Buhl-Mortensen 2017, Parga Martínez et al 2020). TUC-based surveys have provided litter density estimates ranging between 279 items km^{-2} in the Norwegian Sea and 813–6717 items km^{−2} in the deep Arctic Ocean (Buhl-Mortensen and Buhl-Mortensen 2017, Parga Martínez et al 2020). Commonly the camera systems on such devices face vertically downward and film the seafloor from a height of 1-3 m. The field of view of the camera, its height above the seafloor and the course of the deploying vessel determine the region of the seafloor imaged. They are the most cost effective means for seafloor image exploration, in terms of initial and maintenance cost, survey speed and coverage and can be used from various sizes of ships. Flying and bottom contacting camera sleds hold the advantage that they can achieve large coverage in a fraction of time that would be required by ROVs. However, the field of view of camera sleds is limited due to the close proximity of the camera to the seabed, they lack manoeuvrability, and there is a high risk for collision in rough terrains. Towed and flying camera sleds hold the same advantages, but image scaling is harder to achieve due to the varying distance of the camera to the seabed during rough sea conditions and due to changes in bottom topography. However, this can be overcome by logging of altitude and lasers in the field of view as a size reference (Bergmann and Klages 2012).

6.3.2. Image handling: analysis, processing, annotation, management and tailoring

The application of imaging and video technology to detect, identify and quantify different kinds of litter in marine environments leads to large amounts of image and video data that must be archived, analysed and evaluated. The basic issue of archiving is addressed by publicly funded international databases such as PANGAEA (www.pangaea.de) or other national non-profit organisations. Different software systems for manual image and video annotation have been developed in the last 10 years, and most of them are available as open source. One example is the VARS for analysing video and images from a variety of platforms (Schlining and Jacobsen Stout 2006). A GUI front end and a database backend make VARS data entry, retrieval and long-term storage possible (Schlining and Jacobsen Stout 2006). Other very

popular examples for manual image or ROI annotation are SQUIDLE, CATAMI, PAPARA(ZZ)I (Marcon and Purser 2017), ECOTAXA (Picheral et al 2017), BIIGLE (Ontrup et al 2009, Langenkämper et al 2017), and VARS (Schlining and Jacobsen Stout 2006). A review is provided in Gomes-Pereira et al (2016). Some systems have a particular focus (e.g. plankton classification in ECOTAXA) and some systems are designed more or less for general purpose such as VARS and BIIGLE2Go (Zurowietz et al 2019), and BIIGLE 2.0 (Langenkämper et al 2017), which is used for the litter time-series at HAUSGARTEN observatory (Tekman et al 2017). A very important feature of these tools is the implementation of hierarchical catalogues or dictionaries. The ability to apply the hierarchical relationships of categories allows for classification and searches on various levels of abstraction. For example, annotators may manually enter observations at the greatest detail, but they may wish to conduct a survey that utilises data at the material level because it is more meaningful to identify sources. This hierarchical system has, for instance, been employed by Schlining et al (2013) where litter was identified at a specific level (e.g. plastic crisp bag) but it could be queried for at a higher level (i.e. plastic, metal, wood, glass) so that various litter observations in MBARI's VARS database could be retrieved for further analysis at various levels of detail (Schlining et al 2013). Since the annotation of litter in images and videos has started recently, no standards for annotation catalogues and best practice protocols have been defined yet. Thus, experiences and recommendations like the RecoMIA guidelines (Schoening et al 2016) should be considered to increase efficiency and effectiveness in future projects.

Computational object detection aims at the detection and outlining of objects of interest in the images and has great potential to make image annotation more efficient and effective. Usually not much knowledge about litter exists prior to a visual inspection. In addition, many different classes of litter are of interest, all of them featuring different visual properties (size, shape, colour, texture) and a considerable intra-class variance. Thus, a system that marks and outlines general ROIs could be a helpful assistance for manual annotation done by human expert observers. For the purpose of object detection an algorithm inspects all pixels (or groups of neighbouring pixels) in one image and decides upon the degree of novelty, level of interest, or usefulness.

One way of object detection is based on learning a background model from observations (i.e. images/video). If the feature contrast between one pixel (group) and the background model (e.g. describing the seafloor) is strong enough, an object of interest is detected and marked in the image. Examples for such approaches can be found in Edgington *et al* (2003), Cline *et al* (2008),

Möller *et al* (2016) and others. Recently, deep-learning algorithms have led to new approaches for the problem of object detection in benthic image data (Zurowietz *et al* 2018). As the success of such approaches depends on the availability of sufficient training data, citizen science-based object detection results have also been tested for training such deep networks as well (Langenkämper *et al* 2019).

Lessons are to be learnt from machine learning applications, neural and Bayesian networks, and similar innovative methods that have started being used for quick and automated processing of aerial or satellite images for beach and floating litter (Franceschini *et al* 2019, Gonçalves *et al* 2020).

6.3.3. Development needs for image-based monitoring It is essential that image-based monitoring is harmonised so that results from different surveys made with different cameras can be compared. Despite the mentioned technological breakthroughs and software tools that can make the process of data annotation more efficient, other aspects of image interpretation have to be considered as well. Large-scale and temporal trend assessments of marine litter require agreed reporting units, validated data (i.e. image annotation accuracy) and a defined set of metadata and dictionaries (see above). These enable the use of harmonised datasets for data analysis and also inform about potential non-compatibility of data in order to avoid erroneous interpretations. Agreed coding and interoperability of databases both from the information technologies side and the content description including metadata sets are essential. At present, given the heterogeneity of data sources and collecting protocols, the available information is so variable that its integration for large-scale and trend assessments is still challenging. In Europe, the necessity of developing a collection system for compiling all the data in order to facilitate further analysis in the frame of the MSFD has been already recognised (Galgani et al 2013a, Molina Jack et al 2019). The creation of a comprehensive database portal system requires further efforts of homogenisation of existing formats (Galgani et al 2018a), in-line with data regulations such as INSPIRE and the needs of environmental protection frameworks. At international level beyond the EU there is currently no agreed database format for enabling future large-scale assessments. This should be part of a global Integrated Marine Debris Observing System (Maximenko et al 2019) including modelling support in order to assess litter pathways and trends at large scale (see section 7).

Acoustic surveys for mapping of larger litter items could potentially help to fill knowledge gaps. For example, in the Gulf of the Farallones side scan sonars detected 55 gallon drums (Karl *et al* 1994) and the same approach has also been useful to locate and retrieve large derelict fishing nets or pots (Havens *et al* 2011, Sullivan *et al* 2019). Also, a full-coverage

multibeam bathymetric mapping survey in the Venice lagoon showed average densities of 7.5 items km⁻² with highest levels in the Grand Canal near Venice and Chioggia (1161 items km^{-2}) (Madricardo *et al* 2019). Another approach to assess litter on the seafloor, could be the use of hyperspectral camera technology, an approach that has been suggested for remote sensing of plastic debris floating at the ocean surface (Goddijn-Murphy et al 2018) and currently used for habitat surveys as well as sub-sea pipeline and archaeological inspection (Johnsen et al 2016). The method relies on a richer colour spectrum than afforded by the limited red-green-blue colour spectrum of the human eye or conventional cameras. Deployed from ROVs or towed platforms, it could for instance shine light on unidentifiable small white fragments that are hard to see on the seafloor and improve polymer or material classification. First trials were promising such that optical fingerprints may be used for automatic classification of plastic debris by computer algorithms (Nornes 2015).

7. Modelling quantities and pathways of seafloor litter: wishes and reality

Given the challenging character of collecting seafloor observations, it seems reasonable assuming that seafloor litter inventories will always remain undersampled if based solely on sea-going activities. Hence, modelling is needed to interpret and spatially extend in situ observations so that future field research can be guided and potential hotspot and accumulation areas identified. Models on marine litter come in many varieties, from very simple budget-style mathematical equations (Koelmans et al 2017, Lebreton et al 2019) to full-blown simulations of plastic dispersion based on fine-resolution outputs from OGCMs (Lebreton et al 2018, Mountford and Morales Maqueda 2019, Onink et al 2019, Wichmann et al 2019). Regional approaches for surface macrolitter modelling are becoming available (Macias et al 2019, Miladinova et al 2020). All models, however, aim to represent a subset of reality (not the full reality) and that they start with assumptions simplifying the mathematical equations governing the problem (Hardesty et al 2017).

Models on transport and accumulation of marine litter rely on two sets of governing equations: those of the ocean flow and those of the litter items, of which transport-easing lightweight plastics are a large part on the seafloor, though possibly less than on beaches and floating at the sea surface. The first set is relatively well understood from the principles in the physical laws of fluids, and after decades of development the skill of hydrodynamic models that simulate ocean flow is fairly good. OGCMs with global coverage that resolve all flow above 1/12° are now routinely built, run and compared to observations from satellites and *in situ* measurements. Data from these simulations

over time scales of decades is available publicly (Law Chune *et al* 2019), although the sheer amount of storage space needed to store these runs (tens of Terabytes) is often a challenge to cope with. The latest generation of global circulation models has even finer resolution (for example the new 1/100° global MIT-gcm run at NASA) and is able to resolve not only the currents but also tides and waves.

Advanced codes also exist to simulate the transport of virtual particles within this modelled ocean flow, in the so-called Lagrangian framework (van Sebille et al 2018), with the focus on plastics for obvious reasons. There are also models in the Eulerian framework, as illustrated by Mountford and Morales Maqueda (2019). However, the main difficulty lies in making these virtual particles 'behave like plastics' (van Sebille et al 2020). This is because the governing equations of plastic behaviour are far less known than those of the ocean flow. It is for example unclear how plastic particles in the real ocean fragment, how their density changes due to weathering and biofouling, or how they are mixed down in the water column and onto beaches by breaking waves. While efforts are underway to capture these biogeophysical and chemical effects on the plastic particle properties in models (e.g. in the OceanParcels framework) (Lange and van Sebille 2017), observational data to constrain these processes are severely lacking. Systematic collection of information on polymer type and, subsequently, density, would be helpful to understand plastic dynamics and density changes in the marine environment.

Furthermore, like any model, models of marine litter require initial conditions. For litter transport and dispersal models, these initial conditions are the amounts, the locations where and the times when plastics enter the oceans. While considerable effort is made to create data sets of plastic sources (Jambeck et al 2015, Lebreton et al 2017), many models (Maximenko et al 2012, Onink et al 2019, Steri et al 2020) assume, for simplicity, a uniform starting distribution of plastic over the global ocean. The lack of good data on when and where plastic enters the ocean (sources), combined with the limited understanding on the biogeophysical and chemical changes of plastic items in the ocean (Bond et al 2018), means that models typically focus on resolving relative patterns rather than absolute magnitudes of the distribution of marine plastics. Therefore, in order to obtain an inventory (e.g. an absolute distribution) of marine plastics, the models will need to be combined with observational data.

To do this, the spatial patterns of accumulation (convergence and divergence) from models can be regressed onto the observations to nudge the model solutions to the observations. In essence, the unit-less spatial patterns that come out of modelling are hence combined with the sparse observations that do have units. However, even for the surface ocean

(where the amount of observations is relatively high and OGCMs typically have highest skill), the correlations between observations and models are not very good. van Sebille *et al* (2015) showed that in the North Atlantic the correlation between observations and models is essentially zero. Furthermore, the final inventory depends strongly on which model is used, with, in some regions, a disagreement of more than a factor of 100 between different models. Likely, this is mostly an issue with the sources, although missing physical processes might also play a role in this discrepancy (Onink *et al* 2019).

Combining models and observations for seafloor plastic will be even more difficult than for the surface ocean. This is both because the processes that govern the sinking of plastic from the surface to the deep sea are very poorly understood (Katija et al 2017, Kooi et al 2017, Choy et al 2019, Tekman et al 2020), and also because the OGCMs typically have far less skill in the deep ocean than near the ocean surface. Most models work with fixed layers (so-called z-models) and the thickness of these layers typically increases from a few metres near the surface to tens to hundreds of metres in the abyssal ocean (Griffies et al 2000). This means that bathymetric features such as deep canyons and seamounts are very poorly represented in these models (Ramos-Musalem and Allen 2020), and that near-bottom flows are not resolved. Even the bottom Ekman layer, with a thickness of about 50 m, is often not well resolved in these fixed-layer

Another class of models exist (known as sigmamodels) where the layers follow the terrain. These models, of which the so-called ROMS is the most prominent example, resolve the deep ocean flow much better. Even though these models are seldom run at global scale, they might be very useful tools at the local to regional scales they are designed for Jalón-Rojas et al (2019a). Nevertheless, these sigmalayer models are probably the most promising route for global-modelling of the transport of seafloor plastics. Plastics modelling can learn lessons in this respect from biologists studying the dispersion and connectivity of biota between hydrothermal vents (Vic et al 2018). While typically run at scales of a few hundred kilometres, the transport of biotic material between different hydrothermal vent fields can now be modelled with high accuracy, including the effect of breaking tidal waves on steep topography.

Yet, even with perfect hydrodynamic models, it will still be challenging to combine models and observations in order to obtain an inventory of seafloor litter. One reason for this is that the spatial heterogeneity of litter including plastics on the seafloor is likely much higher than on the surface ocean, although this might be challenged if it could be further demonstrated that some seafloor features, such as submarine canyon axes, behave as light litter concentrators (Tubau *et al* 2015). Would spatial heterogeneity be

high, the number of observations needed will, therefore, be even higher than at the ocean surface. This poses certainly a challenge to the seafloor observation community.

A different approach, independent of hydrodynamic models, is that by Gutow et al (2018) who used Maximum entropy (Maxent) and RF to predict the distribution of seafloor litter in the southern North Sea as a function of bottom trawling intensity, distance to major shipping route, water depth, distance to coast, and bottom shear stress. Maxent was applied to presence data only whereas RF used presence/absence data. The models were not able to confirm any correlation between the occurrence of litter on the seafloor and any of the selected environmental variables. Accordingly, the authors were not able to clearly identify factors that sculpt the distribution of seafloor litter nor were they able to predict litter distribution. Notwithstanding, the results indicated that bottom shear stress was the most influential variable whereas trawling intensity was less important though the great majority of litter items originated from fisheries. The authors suggested that seafloor litter in the shallow shelf sea region of the southern North Sea is subject to intense post-deposition near-bottom dispersal.

The paragraphs above highlight the urgent need for quantitative assessments, which will help increase the amount of valuable background information that could be used for future model development, groundtruthing and also to satisfy some critical needs such as comparable information on litter quantity or property information such as e.g. buoyancy, shape and size (Kooi and Koelmans 2019). Actually, this touches the core aim of this paper: critically pointing to the elements that could help moving forward.

In short, modelling can be a very useful tool to complement, extrapolate and interpret sparse observations of seafloor litter (Jalón-Rojas et al 2019b), but a major effort is needed to create models that accurately resolve the near-bottom flow on a multiplicity of scales (from global to regional and local) and that incorporate realistic sinking of plastic items (Egger et al 2020). Whereas lessons can be learned from the community that models the connectivity of deep hydrothermal vents, the much larger spatial scales and longer time scales are complications unique to seafloor litter. Furthermore, it is still unclear exactly which type of observations of seafloor litter are most needed to constrain the models. Despite these drawbacks, an effort should be made soon to identify and fully incorporate modelling views and needs when defining future seafloor litter observation protocols and procedures, and also the much-needed Joint Litter Category List (Fleet et al 2020). Alternative approaches, such as the one by Gutow et al (2018) can also provide valuable insight. It is time to move forward from the current, essentially descriptive era

to an era of in depth understanding and forecasting capabilities regarding seafloor litter.

8. Final recommendations

Although the number of studies on seafloor macrolitter has increased over the past decade, it lies still far behind the number undertaken in other environments and size classes (figure 2). One major drawback is that campaigns providing data on seafloor macrolitter were initially designed for other purposes. Two main methods have been used: bottom trawling and imagery, which have confirmed the seafloor as a major sink for marine litter. Nevertheless, due to limited survey efforts, it can be assumed that some major accumulation areas, e.g. in the deep sea, have yet to be identified. However, surveys have shown that in some locations litter concentrations reach densities comparable to landfills on land (figure 1) and warrant reflections on specific policy needs for minimisation and, whenever possible, remediation. Mapping of hotspot areas is therefore an urgent need. Likewise, the assessment of trends in the deep sea and in remote areas, such as the Polar Regions, needs to start in order to provide warnings and, eventually, invert trends. Furthermore, the assessment of different litter types, such as fishing gear, household litter, shippingderived litter, construction and historical dumping requires specific approaches. The reduction of litter input through measures based on the identification of sources is a priority and eventual in situ removal activities must be carefully assessed.

The growing interest in marine litter, and its inclusion in legislative environmental protection frameworks, has led to an increase in the availability of monitoring and seafloor litter occurrence data. Still, due to methodological constraints, data are often not comparable. There is an urgent need to solve practical problems that prevent achieving a monitoring coverage that would support the needed policy implementation. This includes identification of litter pathways, sources and accumulation areas, and then monitoring their evolution over time in order to assess temporal trends and measure's effectiveness. International frameworks providing policy tools and large-scale agreements for action against marine litter require scientifically sound data for comparable assessments and prioritisation of efforts.

Newer methodologies, such as high-resolution ROV and AUV imaging, are being more widely employed but they also demand agreements on protocols and data formats in order to provide comparable data. Internationally agreed protocols should provide a common litter typology (Fleet *et al* 2020), size limits and ranges, survey transects and conduction parameters, methodologies for survey area quantification and other provisions for harmonised monitoring. For instance, defining the lower size limit of a particular method is essential but challenging. Automated

analysis methods including image analysis through machine learning model development and analysis of large image data sets shall provide future opportunities for rapid, large-scale identification and monitoring of debris accumulation. The confluence of data from different survey types and data sources needs agreement on data units, formats, and consistent mandatory metadata. The management of such data, including the ingestion of data from different sources, as well as data accessibility and ownership, coding of data elements and mapping remains challenging and should be addressed immediately.

Modelling developments could provide crucial insight to understand litter transport and accumulation on the seabed, but this will first require understanding the basics of litter behaviour (especially plastics) in the water column and near the sea floor. The ROMS in particular might prove especially useful at the local to regional-scales. There are probably lessons to learn from other modelling approaches such as those targeting organism distribution, dispersal and connectivity across habitats on the seafloor. However, the diversity of spatial and time scales, often very large, unique to seafloor litter, poses additional challenges to modelling.

The establishment of agreed baseline concentration values for seafloor litter in its enormous variety is among the challenges towards an efficient protection of the sea and in particular deep-sea environments. For policy implementation, the development of threshold values for seafloor litter is being discussed (e.g. by the EU MSFD Technical Group on Marine Litter) and requires quantitative knowledge about seafloor litter abundance. In conclusion, a better understanding of the seafloor environment in order to properly assess the effects of human pressures, with the ultimate aim of mitigate them, is sorely needed to preserve the health of the ocean for future generations.

Data availability statement

The data that support the findings of this study are available upon reasonable request from the authors.

Acknowledgments

Recognizing the need to expand the focus of seafloor investigations, the significance of seafloor macrolitter, and the potential benefits of moving towards harmonised litter monitoring at large scale, the European Commission Joint Research Centre and the Alfred-Wegener-Institut, Helmholtz-Zentrum für Polar- und Meeresforschung organised a dedicated workshop. Discussions amongst experts in that field allowed identifying topics, needs, and possible ways forward towards better assessments of seafloor litter. This paper provides the outcome from that workshop, which was held in Bremerhaven, Germany, on the

30 and 31 of May 2018. Authors are grateful to Martina Pierdomenico and Daniele Casalbore from the National Research Council (CNR), and Francesco Chiocci from the University of Rome La Sapienza, Italy, for providing the pictures in figure 1, and to Caladan Oceanics for providing the picture in figure 8(c). Thanks are also given to J L Casamor and J Beerman for working out some of the figures. MC and ASV acknowledge support from Red BAMAR (ref. CGL2016-81854-REDT), a research network on marine litter sponsored by the Spanish Government; IDEM project (Implementation of the MSFD to the DEep Mediterranean Sea, agreement number 11.0661/2017/750680/SUB/ENV.C2), of the Directorate General for Environment of the EC; and CRG on Marine Geosciences (ref. 2017 SGR 315) of Generalitat de Catalunya autonomous government. EvS was supported by the European Research Council (ERC) under the European Union's Horizon 2020 research and innovation programme (Grant agreement 715386). TM acknowledges Estonian Environmental Investment Center projects 15425 (Marine litter in the small islands of Estonia) and 13382 (Monitoring of seafloor litter in coastal sea of Estonia, development of methodology and assessment for MSFD reporting). LW acknowledges support from Nekton, a not-for-profit research foundation and a UK registered charity. We sincerely value the comments of two anonymous reviewers, who improved an earlier version of this paper. This publication is Eprint ID 52860 of the Alfred-Wegener-Institut Helmholtz-Zentrum für Polar- und Meeresforschung.

ORCID iDs

Miquel Canals https://orcid.org/0000-0001-5267-7601

Michela Angiolillo https://orcid.org/0000-0001-5420-8868

Anna Sanchez-Vidal https://orcid.org/0000-0002-8209-1959

References

Abu-Hilal A and Al-Najjar T 2009 Marine litter in coral reef areas along the Jordan Gulf of Aqaba, Red Sea *J. Environ. Manage.* **90** 1043–9

Adams P B *et al* 1995 Population estimates of Pacific coast groundfishes from video transects and swept-area trawls *Fish. Bull.* **93** 446–55

Addamo A M, Laroche P and Hanke G 2017 *Top Marine Beach Litter Items in Europe* (Luxembourg: Publications Office of the European Union) EUR 29249 EN, JRC108181, (https://doi.org.10.2760/496717)

Aliani S, Griffa A and Molcard A 2003 Floating debris in the Ligurian Sea, northwestern Mediterranean *Mar. Pollut. Bull.* 46 1142–9

Alvito A *et al* 2018 Amount and distribution of benthic marine litter along Sardinian fishing grounds (CW Mediterranean Sea) *Waste Manage.* 75 131–40

Aminot Y *et al* 2020 Leaching of flame-retardants from polystyrene debris: bioaccumulation and potential effects on coral *Mar. Pollut. Bull.* **151** 110862

- Amon D J et al 2020 Deep-sea debris in the central and western Pacific Ocean Front. Mar. Sci. 7 369
- Angiolillo M 2019 Debris in deep water World Seas: An Environmental Evaluation, Vol III: Ecological Issues and Environmental Impacts ed C Sheppard (Amsterdam: Elsevier) pp 251–68
- Angiolillo M *et al* 2015 Distribution and assessment of marine debris in the deep Tyrrhenian Sea (NW Mediterranean Sea, Italy) *Mar. Pollut. Bull.* **92** 149–59
- Angiolillo M and Fortibuoni T 2020 Impacts of marine litter on Mediterranean reef systems: from shallow to deep waters Front. Mar. Sci. 7 581966
- Ardizzone G, Belluscio A and Maiorano L 2006 Long-term change in the structure of a *Posidonia oceanica* landscape and its reference for a monitoring plan *Mar. Ecol.* 27 299–309
- AWARE Foundation 2015 Project AWARE: Dive Against Debris®—distinctive specialty course instructor guide. Product No. 70280 (Rev.01/2016), v. 1.2, p 41 (available at: https://issuu.com/projectaware/docs/dad_instructor_guide_v1-1_en)
- Baeta F, Costa M J and Cabral H 2009 Trammel nets' ghost fishing off the Portuguese central coast Fish. Res. 98 33-39
- Baleta T, Ribbink T and Bray D 2017 Marine litter monitoring manual African Marine Waste Network project of the Sustainable Seas Trust, in consultancy with the Western Indian Ocean Marine Science Association, Zanzibar, Tanzania, p 60
- Barnes D K A, Galgani F, Thompson R C and Barlaz M 2009 Accumulation and fragmentation of plastic debris in global environments *Phil. Trans. R. Soc.* B **364** 1985–98
- Barry J P and Baxter C H 1993 Survey design considerations for deep-sea benthic communities using ROVs MTS J. 26 20–26
- Battaglia P et al 2016 Diet and first documented data on plastic ingestion of *Trachinotus ovatus* L. 1758 (Pisces: Carangidae) from the Strait of Messina (central Mediterranean Sea) *Ital. I. Zool.* 83 121–9
- Bauer L J, Kendall M S and Jeffrey C F G 2008 Incidence of marine debris and its relationships with benthic features in Gray's Reef National Marine Sanctuary, Southeast USA *Mar. Pollut. Bull.* 56 402–13
- Bauer-Civiello A, Loder J and Hamann M 2018 Using citizen science data to assess the difference in marine debris loads on reefs in Queensland, Australia *Mar. Pollut. Bull.* 135 458–65
- Bavestrello G, Cerrano C, Zanzi D and Cattaneo-Vietti R 1997 Damage by fishing activities to the Gorgonian coral Paramuricea clavata in the Ligurian Sea Aquatic Conserv. Mar. Freshwater Ecosyst. 7 253–62
- Bełdowski J *et al* 2016 Chemical munitions search & assessment—an evaluation of the dumped munitions problem in the Baltic Sea *Deep-Sea Res.* II 128 95–95
- Beldowski J et al 2019 Sea-dumped ammunition as a possible source of mercury to the Baltic Sea sediments Sci. Total Environ. 674 363–73
- Bergmann M and Klages M 2012 Increase of litter at the Arctic deep-sea observatory HAUSGARTEN *Mar. Pollut. Bull.* 64 2734–41
- Bergmann M, Tekman M B and Gutow L 2017 LITTERBASE: an online portal for marine litter and microplastics and their implications for marine life *Fate and Impact of Microplastics in Marine Ecosystems*, (MICRO 2016), ed J Baztan, B Jorgensen, S Pahl, R Thompson and J Vanderlinden (Amsterdam: Elsevier) p 2
- Bertrand J A, Gil de Sola L, Papaconstantinou C, Relini G and Souplet. A 2002a The general specifications of the MEDITS surveys Sci. Mar. 66 9–17
- Bertrand J A, Leonori I, Dremière P-Y and Cosimi G 2002b Depth trajectory and performance of a trawl used for an international bottom trawl survey in the Mediterranean *Sci. Mar.* **66** 169–82
- Besseling E, Quik J T K, Sun M and Koelmans A A 2017 Fate of nano- and microplastic in freshwater systems: a modeling study Environ. Pollut. 220 540–8

- Bingel F, Avsar D M and Unsal M 1987 A note on plastic materials in trawl catches in the north-eastern Mediterranean *Meeresforscher* **31** 227–33
- Bo M *et al* 2014 Fishing impact on deep Mediterranean rocky habitats as revealed by ROV investigation *Biol. Conserv.* 171 167–76
- Bo M et al 2015 Persistence of pristine deep-sea coral gardens in the Mediterranean Sea (SW Sardinia) PloS One 10 e0119393
- Bo M *et al* 2011 Characteristics of the mesophotic megabenthic assemblages of the Vercelli Seamount (North Tyrrhenian Sea) *PloS One* 6 e16357
- Bond T, Ferrandiz-Mass V, Felipe-Sotelo M and van Sebille E 2018 The occurrence and degradation of aquatic plastic litter based on polymer physicochemical properties: a review *Crit. Rev. Environ. Sci. Technol.* 48 685–722
- Borrelle S B *et al* 2020 Predicted growth in plastic waste exceeds efforts to mitigate plastic pollution *Science* 369 1515–8
- Boutros N, Shortis M R and Harvey E S 2015 A comparison of calibration methods and system configurations of underwater stereo-video systems for applications in marine ecology *Limnol. Oceanogr. Methods* 13 224–36
- Brown J and Macfadyen G 2007 Ghost fishing in European waters: impacts and management responses *Mar. Policy* 31 488–504
- Buhl-Mortensen L and Buhl-Mortensen P 2017 Marine litter in the Nordic Seas: distribution composition and abundance Mar. Pollut. Bull. 125 260–70
- Canals M et al 2006 Flushing submarine canyons Nature 444 354–7
- Caress D and Kirkwood W 2001 High resolution mapping with AUVs: payload development issues in support of oceanographic science Oceanology Int.—Americas Conf., AUV Sensor Workshop Proc. (Miami, FL) p 8
- Caress D W et al 2008 High-resolution multibeam, sidescan, and subbottom surveys of seamounts, submarine canyons, deep-sea fan channels, and gas seeps using the MBARI AUV D. Allan B Marine Habitat Mapping Technology for Alaska, ed J R Reynolds and H G Greene (Fairbanks, AK: Alaska Sea Grant College Program, University of Alaska Fairbanks) pp 47–70
- Carr H A 1988 Long term assessment of a derelict gillnet found in the Gulf of Maine 'A Partnership of Marine Interests' Proc. (OCEANS 1988) pp 984–6
- Carr H A and Cooper R 1987 Manned submersible and ROV assessment of ghost gillnets in the Gulf of Maine OCEANS 1987 (Halifax, NS, Canada) pp 622–4
- Cau A *et al* 2017 Submarine canyons along the upper Sardinian slope (Central Western Mediterranean) as repositories for derelict fishing gears *Mar. Pollut. Bull.* **123** 357–64
- Cau A *et al* 2020 Benthic crustacean digestion can modulate the environmental fate of microplastics in the deep sea *Environ*. *Sci. Technol.* 54 4886–92
- Cau A *et al* 2018 Dumping to the abyss: single-use marine litter invading bathyal plains of the Sardinian margin (Tyrrhenian Sea) *Mar. Pollut. Bull.* **135** 845–51
- Chadwick W W et al 2010 Spotlight 1: axial seamount Oceanography 23 38–39
- Chaffey M, Pearce A and Herlien R 1993 Distributed data and computing system on an ROV designed for ocean science *IEEE Oceans1993 Conf. Proc. (Victoria, BC, Canada)* (https://doi.org.10.1109/OCEANS.1993.326198)
- Chiappone M, Dienes H, Swanson D W and Miller S L 2005 Impacts of lost fishing gear on coral reef sessile invertebrates in the Florida Keys National Marine Sanctuary *Biol. Conserv.* 121 221–30
- Chiba S et al 2018 Human footprint in the abyss: 30 year records of deep-sea plastic debris Mar. Policy 96 204–12
- Choy C A *et al* 2019 The vertical distribution and biological transport of marine microplastics across the epipelagic and mesopelagic water column *Sci. Rep.* 9 7843
- Clague D A et al 2017 High-resolution AUV mapping and targeted ROV observations of three historical lava flows at axial seamount *Oceanography* 30 82–99

- Cline D, Edgington D and Jerome M 2008 An automated visual event detection system for cabled observatory video OCEANS 2007 (Vancouver, BC) pp 1–5
- Cole M, Lindeque P, Halsband C and Galloway T S 2011 Microplastics as contaminants in the marine environment: a review Mar. Pollut. Bull. 62 2588–97
- Colmenero A, Barría C, Broglio E and García-Barcelona S 2017 Plastic debris straps on threatened blue shark *Prionace* glauca. Mar. Pollut. Bull. 115 436
- Consoli P *et al* 2018 Marine litter in an EBSA (Ecologically or Biologically Significant Area) of the central Mediterranean Sea: abundance, composition, impact on benthic species and basis for monitoring entanglement *Environ. Pollut.* 236 405–15
- Consoli P *et al* 2020a Characterization of seafloor litter on Mediterranean shallow coastal waters: evidence from Dive Against Debris®, a citizen science monitoring approach *Mar. Pollut. Bull.* **150** 110763
- Consoli P *et al* 2020b The impact of marine litter from fish aggregation devices on vulnerable marine benthic habitats of the central Mediterranean Sea *Mar. Pollut. Bull.* **152** 110928
- Cowger W *et al* 2020 EXPRESS: reporting guidelines to increase the reproducibility and comparability of research on microplastics *Appl. Spectrosc.* **74** 1066–77
- Cózar A et al 2014 Plastic debris in the open ocean Proc. Natl Acad. Sci. 111 10239–44
- Cózar A et al 2015 Plastic accumulation in the Mediterranean sea PloS One 10 e0121762
- Curry A 2016 Weapons of war litter the ocean floor *Hakai* magazine Coastal Science and Societies (available at: www.hakaimagazine.com/features/weapons-war-litter-ocean-floor/)
- Czub M *et al* 2018 Deep sea habitats in the chemical warfare dumping areas of the Baltic Sea *Sci. Total Environ*. **616–617** 1485–97
- Da Ros L *et al* 2016 Hands-on manual to prevent and reduce abandoned fishing gears at sea *Project Report* (available at: www.life-ghost.eu/index.php/en/downloads/disseminationdeliverables/summary/5-disseminationdeliverables/373hands-on-manual-to-prevent-and-reduce-abandoned fishing-gears-at-sea; Accessed September 18, 2020)
- Davis D and Tusting R 1991 Quantitative benthic photography using laser calibrations *Undersea World 1991* (San Diego: West Star Productions) pp 39–43
- Dawe T C, Stakes D S, Mcgill P R, Barry J and Etchemendy S 1998 Subsea instrument deployments: methodology and techniques using a work class remotely operated vehicle (ROV) *IEEE Oceans'98 Conf. Proc. (Nice, France)* (https://doi.org.10.1109/OCEANS.1998.726340)
- Dayton P K and Robilliard G A 1971 Implications of pollution to the McMurdo Sound benthos *Antarct. J. USA* **6** 53–56
- de Carvalho-souza G F et al 2018 Marine litter disrupts ecological processes in reef systems Mar. Pollut. Bull. 133 464–71
- de Haan W P, Sanchez-Vidal A and Canals M on behalf of the NUREIEV1 Shipboard Scientific Party 2019 Floating microplastics and aggregate formation in the Western Mediterranean Sea *Mar. Pollut. Bull.* 140 523–35
- de Stephanis R, Giménez J, Carpinelli E, Gutierrez-Exposito C and Cañadas A 2013 As main meal for sperm whales: plastics debris Mar. Pollut. Bull. 69 206–14
- Debrot A O, Vinke E, van der Wende G, Hylkema A and Reed J K 2014 Deepwater marine litter densities and composition from submersible video-transects around the ABC-islands, Dutch Caribbean *Mar. Pollut. Bull.* **88** 361–5
- Dederer G and Schulz M 2016 Monitoring of marine litter on the seafloor Coherent Monitoring of the Pollution of German Marine and Coastal Waters with Anthropogenic Litter and of Ecological Consequences, Focussing on the Identification of Litter Sources (Report of an R&D project funded by the Federal Environmental Agency) p 210
- Deidun A et al 2015 First characterization of a Leiopathes glaberrima (Cnidaria: Anthozoa: Antipatharia) forest in Maltese exploited fishing grounds Ital. J. Zool. 82 1–10

- Devriese L I, De Witte B, Vethaak A D, Hostens K and Leslie H A 2017 Bioaccumulation of PCBs from microplastics in Norway lobster (*Nephrops norvegicus*): an experimental study *Chemosphere* **186** 10–16
- Dias F C et al 2015 Area estimation of deep-sea surfaces from oblique still images PloS One 10 e0133290
- Donohue M J, Boland R C, Sramek C M and Antonelis G A 2001
 Derelict fishing gear in the Northwestern Hawaiian Islands:
 diving surveys and debris removal in 1999 confirm
 threat to coral reef ecosystems *Mar. Pollut. Bull.*42 1301–12
- Dunlop K M *et al* 2015 An evaluation of deep-sea benthic megafauna length measurements obtained with laser and stereo camera methods *Deep-Sea Res.* I 96 38–48
- Durden J M, Luo J Y, Alexander H, Flanagan A M and Grossmann L 2017 Integrating 'Big Data' into aquatic ecology: challenges and opportunities *Limnol Oceanogr. Bull.* 26 101–8
- Durden J M *et al* 2016 Perspectives in visual imaging for marine biology and ecology: from acquisition to understanding *Oceanogr. Mar. Biol. Annu. Rev.* 54 1–72
- Dyneema 2008 Dyneema® high-strength, high-modulus polyethylene fiber *Fact sheet* p 4
- Ebbesmeyer C C and Ingraham W J 1994 Pacific toy spill fuels ocean current pathways research EOS 75 425–30
- Edgington D R *et al* 2003 Automated event detection in underwater video *OCEANS* 2003 (Cat. No.03CH37492) (San Diego, CA, USA) vol 5 pp 2749–53
- Egger M, Sulu-Gambari F and Lebreton L 2020 First evidence of plastic fallout from the North Pacific Garbage Patch Sci. Rep. 10 7495
- Eleftheriou A and Moore D C 2005 Macrofauna techniques Methods for the Study of Marine Benthos, ed A Eleftheriou and A Mcintyre (Oxford, UK: Blackwell Science Ltd.) pp 160–228
- Engler R E 2012 The complex interaction between marine febris and toxic chemicals in the ocean *Environ. Sci. Technol.* 46 12302–15
- Erzini K *et al* 2008 Catches in ghost-fishing octopus and fish traps in the northeastern Atlantic Ocean (Algarve, Portugal) *Fish. Bull.* **106** 321–7
- European Commission 2008 Directive 2008/56/EC of the
 European Parliament and of the Council of 17 June 2008
 establishing a framework for community action in the field
 of marine environmental policy (Marine Strategy
 Framework Directive) (available at:
 http://ec.europa.eu/environment/marine/eu-coast-andmarine-policy/marine-strategy-frameworkdirective/index_en.htm)
- European Commission 2018 Proposal for a Directive of the European Parliament and of the Council on port reception facilities for the delivery of waste from ships, repealing Directive 2000/59/EC and amending Directive 2009/16/EC and Directive 2010/65/EU (available at: https://ec.europa.eu/info/law/better-regulation/initiatives/com-2018-33_en)
- European Union 2019 Directive (EU) 2019/904 of the European Parliament and of the Council of 5 June 2019 on the reduction of the impact of certain plastic products on the environment (available at: https://eur-lex.europa.eu/eli/dir/2019/904/oj)
- Fabri M-C *et al* 2014 Megafauna of vulnerable marine ecosystems in French Mediterranean submarine canyons: spatial distribution and anthropogenic impacts *Deep Sea Res.* II **104** 184–207
- Feder H M, Jewett S C and Hilsinger J R 1978 Man-made debris on the Bering sea floor *Mar. Pollut. Bull.*
- Fiorentini L, Dremière P-Y, Leonori I, Sala A and Palumbo V 1999 Efficiency of the bottom trawl used for the Mediterranean international trawl survey (MEDITS) *Aquatic Living Resour*. 12 187–205
- Fiorentino F *et al* 2013 Protocol for monitoring marine litter data on a voluntary basis *MEDITS-Handbook*, version n. 9 (2017

- MEDITS Working Group) p 106 (available at: http://dcf-italia.cnr.it/assets/lineeguida/lin1/2018/Manuale%20M-EDITS%202017.pdf)
- Fleet D, Vlachogianni T, Hanke G and MSFD Technical Group on Marine Litter 2020 Joint list of litter categories for marine macrolitter monitoring (in prep.)
- Fossi M C et al 2014 Large filter feeding marine organisms as indicators of microplastic in the pelagic environment: the case studies of the Mediterranean basking shark (*Cetorhinus maximus*) and fin whale (*Balaenoptera physalus*) Mar. Environ. Res. 100 17–24
- Franceschini S *et al* 2019 Rummaging through the bin: modelling marine litter distribution using artificial neural networks *Mar. Pollut. Bull.* 149 110580
- Galgani F 2015 Marine litter, future prospects for research *Front.*Mar. Sci. 2 87
- Galgani F et al 2018a Guidelines and forms for gathering marine litter data EMODnet Thematic Lot n° 4—Chemistry p 58
- Galgani F, Hanke G, Werner S and De Vrees L 2013a Marine litter within the European Marine Strategy Framework Directive ICES J. Mar. Sci. 70 1055–64
- Galgani F et al 2013b Guidance on monitoring of marine litter in European seas JRC Science Policy Report, EUR 26113 EN, Joint Research Centre—Institute for Environment and Sustainability, Publications Office of the European Union, Luxembourg p 128 (available at: https://mcc.jrc.ec.europa.eu/main/dev.py?N=41&O=434&titre_chap=TG%2520-Marine%2520Litter)
- Galgani F *et al* 2000 Litter on the sea floor along European coasts *Mar. Pollut. Bull.* **40** 516–27
- Galgani F, Pham C K, Claro F and Consoli P 2018b Marine animal forests as useful indicators of entanglement by marine litter *Mar. Pollut. Bull.* 135 735–8
- Galgani F, Souplet A and Cadiou Y 1996 Accumulation of debris on the deep sea floor off the French Mediterranean coast Mar. Ecol. Prog. Ser. 142 225–34
- Galil B S, Golik A and Türkay M 1995 Litter at the bottom of the sea: a sea bed survey in the eastern Mediterranean *Mar. Pollut. Bull.* **30** 22–24
- Gall S C and Thompson R C 2015 The impact of debris on marine life *Mar. Pollut. Bull.* **92** 170–9
- García-Rivera S, Sánchez Lizaso J L and Bellido Millán J M 2017 Composition, spatial distribution and sources of macro-marine litter on the Gulf of Alicante seafloor (Spanish Mediterranean) *Mar. Pollut. Bull.* 121 249–59
- García-Rivera S, Sánchez Lizaso J L and Bellido Millán J M 2018 Spatial and temporal trends of marine litter in the Spanish Mediterranean seafloor *Mar. Pollut. Bull.* 137 252–61
- Gerigny O *et al* 2019 Seafloor litter from the continental shelf and canyons in French Mediterranean Water: distribution, typologies and trends *Mar. Pollut. Bull.* **146** 653–66
- Geyer R, Jambeck J R and Law K L 2017 Production, use, and fate of all plastics ever made Sci. Adv. 3 e1700782
- Goddijn-Murphy L, Peters S, van Sebille E, James N A and Gibb S 2018 Concept for a hyperspectral remote sensing algorithm for floating marine macro plastics *Mar. Pollut. Bull.* 126 255–62
- Gomes-Pereira J N et al 2016 Current and future trends in marine image annotation software Prog. Oceanogr. 149 106–20
- Gonçalves G, Andriolo U, Gonçalves L, Sobral P and Bessa F 2020 Quantifying marine macro litter abundance on a sandy beach using unmanned aerial systems and object-printed machine learning methods *Remote Sens.* 12 2599
- Green D S, Boots B, Blockley D J, Rocha C and Thompson R C 2015 Impacts of discarded plastic bags on marine assemblages and ecosystem functioning *Environ. Sci. Technol.* 49 5380–9
- Greenberg M, Sexton K J and Vearrier D 2015 Sea-dumped chemical weapons: environmental risk, occupational hazard *Clin. Toxicol.* **54** 1–13
- Griffies S M et al 2000 Developments in ocean climate modelling Ocean Model. 2 123–92

- Gündoğdu S, Çevik C and Karaca S 2017 Fouling assemblage of benthic plastic debris collected from Mersin Bay, NE Levantine coast of Turkey Mar. Pollut. Bull. 124 147–54
- Gutow L *et al* 2018 Distribution and trajectories of floating and benthic marine macrolitter in the south-eastern North Sea *Mar. Pollut. Bull.* **131** 763–72
- Hardesty B D *et al* 2017 Using numerical model simulations to improve the understanding of micro-plastic distribution and pathways in the marine environment *Front. Mar. Sci.* 4 30
- Harvey J, Zhang Y and Ryan J 2012 AUVs for ecological studies of marine plankton communities Sea Technol. 53 51–54
- Haseler M, Schernewski G, Balciunas A and Sabaliauskaite V 2018 Monitoring methods for large micro- and meso-litter and applications at Baltic beaches J. Coast. Conserv. 22 27–50
- Havens K, Bilkovic D M, Stanhope D and Angstadt K 2011 Fishery failure, unemployed commercial fishers, and lost blue crab pots: an unexpected success story *Environ. Sci. Policy* 14 445–50
- Heifetz J, Stone R P and Shotwell S K 2009 Damage and disturbance to coral and sponge habitat of the Aleutian Archipelago Mar. Ecol. Prog. Ser. 397 295–303
- ICES 2011 Manual for the Baltic International Trawl Surveys (BITS). Copenhagen, Denmark, ICES
- ICES 2012 Manual for the International Bottom Trawl Surveys. Series of ICES Survey Protocols. SISP 1-IBTS VIII, ICES Copenhagen, Denmark
- Ioakeimidis C, Papatheodorou G, Fermeli G, Streftaris N and Papathanassiou E 2015 Use of ROV for assessing marine litter on the seafloor of Saronikos Gulf (Greece): a way to fill data gaps and deliver environmental education *SpringerPlus* 4 463
- Ivar Do Sul J A *et al* 2011 Plastic in the Antarctic environment: are we looking only at the tip of the iceberg? *Oecologia Australis* 15 150–70
- Jalón-Rojas I, Wang X H and Fredj E 2019a A 3D numerical model to track Marine Plastic Debris (TrackMPD): sensitivity of microplastic trajectories and fates to particle dynamical properties and physical processes Mar. Pollut. Bull. 141 256–72
- Jalón-Rojas I, Wang X-H and Fredj E 2019b Technical note: on the importance of a three-dimensional approach for modelling the transport of neustic microplastics *Ocean Sci.* 15 717–24
- Jambeck J R et al 2015 Plastic waste inputs from land into the ocean Science 347 768–71
- Jamieson A J, Malkocs T, Piertney S B, Fujii T and Zhang Z 2017 Bioaccumulation of persistent organic pollutants on the deepest ocean fauna Nat. Ecol. Evol. 1 0051
- Jewett S C 1976 Pollutants of the northeast Gulf of Alaska *Mar. Pollut. Bull.* 7 169
- Johnsen G, Ludvigsen M, Sørensen A and Sandvik Aas L M 2016 The use of underwater hyperspectral imaging deployed on remotely operated vehicles—methods and applications IFAC-PapersOnLine 49 476–81
- June J A 1990 Type, source, and abundance of trawl-caught debris off Oregon, in the Eastern Bering Sea, and in Norton Sound in 1988 Proceedings of the Second International Conference on Marine Debris, 2–7 April 1989, ed R S Shomura and M L Godfrey (Honolulu, HI: NOAA Tech. Mem. NKFS, NOAA-TM-NHFS-SWFSC-154) pp 279–301
- Kaandorp M, Dijkstra H A and van Sebille E 2020 Closing the Mediterranean marine floating plastic mass budget: inverse modelling of sources and sinks *Environ. Sci. Technol.* 54 11980–9
- Kaiser M J, Bullimore B, Newman P, Lock K and Gilbert S 1996 Catches in 'ghost fishing' set nets *Mar. Ecol. Prog. Ser.* 145 11–16
- Kaladharan P, Singh V V, Asha P S, Edward L and Sukhadane K S 2020 Marine plastic litter in certain trawl grounds along the peninsular coasts of India *Mar. Pollut. Bull.* **157** 111299
- Kammann U, Aust M-O, Bahl H and Lang T 2018 Marine litter at the seafloor—abundance and composition in the North Sea and the Baltic Sea *Mar. Pollut. Bull.* 127 774–80

- Karl H A et al 1994 Acoustic mapping as an environmental management tool: I. Detection of barrels of low-level radioactive waste, Gulf of the Farallones National Marine Sanctuary, California Ocean Coast. Manag. 22 201–27
- Katija K, Choy C A, Sherlock R E, Sherman A D and Robison B H 2017 From the surface to the sea floor: how giant larvaceans transport microplastics into the deep sea Sci. Adv. 3 e1700715
- Katsanevakis S and Katsarou A 2004 Influences on the distribution of marine debris on the seafloor of shallow coastal areas in Greece (Eastern Mediterranean) Water Air Soil Pollut. 159 325–37
- Katsanevakis S, Verriopoulos G, Nicolaidou A and Thessalou-Legaki M 2007 Effect of marine litter on the benthic megafauna of coastal soft bottoms: a manipulative field experiment Mar. Pollut. Bull. 54 771–8
- Kaza S, Yao L, Bhada-Tata P and Van Woerden F 2018 What A Waste 2.0: A Global Snapshot of Solid Waste Management to 2050 (Washington, DC: World Bank.)
- Kiessling T, Gutow L and Thiel M 2015 Marine litter as habitat and dispersal vector *Marine Anthropogenic Litter* ed M Bergmann, L Gutow and M Klages (Berlin, Germany: Springer Open) pp 141–81
- Kipson S *et al* 2015 Population structure and conservation status of the red gorgonian *Paramuricea clavata* (Risso, 1826) in the Eastern Adriatic Sea *Mar. Ecol.* **36** 982–93
- Kirby M X 2004 Fishing down the coast: historical expansion and collapse of oyster fisheries along continental margins *Proc. Natl Acad. Sci.* **101** 13096–9
- Kirkwood W J, Bellingham J G, Stannard J, Stein P and Overland J 2001 Development of Dorado/ALTEX vehicle and subsystems Society for Underwater Technology—AUV Masterclass Symp. (Southampton, England)
- Koelmans A A, Bakir A, Burton G A and Janssen C R 2016 Microplastic as a vector for chemicals in the aquatic environment: critical review and model-supported reinterpretation of empirical studies *Environ. Sci. Technol.* 50 3315–26
- Koelmans A A, Kooi M, Law K L and van Sebille E 2017 All is not lost: deriving a top-down mass budget of plastic at sea *Environ. Res. Lett.* **12** 114028
- Koelmans A A, Redondo-Hasselerharm P E, Nor N H M and Kooi M 2020 Solving the non-alignment of methods and approaches used in microplastic research in order to consistently characterize risk *Environ. Sci. Technol.* 54 12307–15
- Kooi M and Koelmans A A 2019 Simplifying microplastic via continuous probability distributions for size, shape, and density *Environ. Sci. Techol. Lett.* **6** 551–7
- Kooi M, van Nes E H, Scheffer M and Koelmans A A 2017 Ups and downs in the ocean: effects of biofouling on vertical transport of microplastics *Environ. Sci. Technol.* 51 7963–71
- Kühn S, Bravo Rebolledo E L and van Franeker J A 2015 Deleterious effects of litter on marine life *Marine Anthropogenic Litter* ed M Bergmann, L Gutow and M Klages (Berlin, Germany: Springer Open) pp 75–116
- Kühn S *et al* 2020 Details of plastic ingestion and fibre contamination in North Sea fishes *Environ*. *Pollut*. 257, 113569
- Kuhnz L A, Ruhl H A, Huffard C L and Smith Jr. K L 2014 Rapid changes and long-term cycles in the benthic megafaunal community observed over 24 years in the abyssal northeast Pacific Prog. Oceanogr. 124 1–11
- Kukulka T, Proskurowski G, Morét-Ferguson S, Meyer D W and Law K L 2012 The effect of wind mixing on the vertical distribution of buoyant plastic debris *Geophys. Res. Lett.* 39 L07601
- Kunz C et al 2008 Deep sea underwater robotic exploration in the ice-covered Arctic ocean with AUVs IEEE/RSJ Int. Conf. on Intelligent Robots and Systems (Nice, 2008) pp 3654–60
- Laist D W 1987 Overview of the biological effects of lost and discarded plastic debris in the marine environment Mar. Pollut. Bull. 18 319–26

- Laist D W 1997 Impacts of marine debris: entanglement of marine life in marine debris including a comprehensive list of species with entanglement and ingestion records *Marine Debris: Sources, Impacts, and Solutions*, ed J M Coe and D B Rogers (Berlin: Springer) pp 99–139
- Lamb J B et~al~2018 Plastic waste associated with disease on coral reefs Science 359 460-2
- Lange M and van Sebille E 2017 Parcels v0.9: prototyping a Lagrangian Ocean Analysis tool for the petascale age *Geosci*. *Model Dev.* 10 4175–86
- Langenkämper D, Simon-Lledó E, Hosking B, Jones D O B and Nattkemper T W 2019 On the impact of Citizen Science-derived data quality on deep learning based classification in marine images *PloS One* 14 e0218086
- Langenkämper D, Zurowietz M, Schoening T and Nattkemper T W 2017 BIIGLE 2.0—browsing and annotating large marine image collections Front. Mar. Sci. 4 83
- Lastras G, Canals M, Ballesteros E, Gili J-M and Sanchez-Vidal A 2016 Cold-water corals and anthropogenic impacts in La Fonera submarine canyon head, northwestern Mediterranean Sea *PloS One* 11 e0155729
- Lau W W Y *et al* 2020 Evaluating scenarios toward zero plastic pollution *Science* 369 1455–61 eaba9475
- Law Chune S, Nouel L, Fernandez E and Derval C 2019 EU
 Copernicus Marine Environment Monitoring Service Product
 User Manual for the GLOBAL Ocean Sea Physical Analysis
 and Forecasting Products,
 GLOBAL_ANALYSIS_FORECAST_PHY_001_024, Ref.
 CMEMS-GLO-PUM-001-024, Iss. 1.4 (available at:
 http://marine.copernicus.eu/documents/PUM/CMEMS-GLO-PUM-001-024.pdf)
- Lebreton L, Egger M and Slat B 2019 A global mass budget for positively buoyant macroplastic debris in the ocean *Sci. Rep.* 9 12922
- Lebreton L C M *et al* 2018 Evidence that the great pacific garbage patch is rapidly accumulating plastic *Sci. Rep.* **8** 4666
- Lebreton L C M et al 2017 River plastic emissions to the world's oceans Nat. Commun. 8 15611
- Lee D-I, Cho H-S and Jeong S-B 2006 Distribution characteristics of marine litter on the sea bed of the East China Sea and the South Sea of Korea *Estuar. Coast. Shelf Sci.* 70 187–94
- Lenihan H S, Oliver J S, Oakden J M and Stephenson M D 1990
 Intense and localized benthic marine pollution around
 McMurdo Station, Antarctica Mar. Pollut. Bull.
 21 422–30
- Li W C, Tse H F and Fok L 2016 Plastic waste in the marine environment: a review of sources, occurrence and effects *Sci. Total Environ.* **566–567** 333–49
- Ling S D et al 2016 Stereo-imaging AUV detects trends in sea urchin abundance on deep overgrazed reefs Limnol. Oceanogr. Methods 14 293–304
- Lopez-Lopez L, González-Irusta J M, Punzón A and Serrano A 2017 Benthic litter distribution on circalittoral and deep sea bottoms of the southern Bay of Biscay: analysis of potential drivers *Cont. Shelf Res.* 144 112–9
- Lundsten L *et al* 2009 Benthic invertebrate communities on three seamounts off southern and central California, USA *Mar. Ecol. Prog. Ser.* 374 23–32
- Macias D, Cózar A, Garcia-Gorriz E, González-Fernández D and Stips A 2019 Surface water circulation develops seasonally changing patterns of floating litter accumulation in the Mediterranean Sea. A modelling approach Mar. Pollut. Bull. 149 110619
- Madricardo F *et al* 2019 Assessing the human footprint on the sea-floor of coastal systems: the case of the Venice Lagoon, Italy *Sci. Rep.* 9 6615
- Madricardo F *et al* 2020 How to deal with seafloor marine litter: an overview of the state-of-the-art and future perspectives *Front. Mar. Sci.* 7 505134
- Madurell T, Orejas C, Requena S, Gori A and Purroy A 2012 The benthic communities of the Cap de Creus canyon

- Mediterranean Submarine Canyons: Ecology and Governance, ed M Würtz et al (Switzerland and Málaga, Spain: IUCN, Gland) pp 123–32
- Maes T *et al* 2018 Below the surface: twenty-five years of seafloor litter monitoring in coastal seas of North West Europe (1992–2017) *Sci. Total Environ.* **630** 790–8
- Marcon Y and Purser A 2017 PAPARA(ZZ) I: an open-source software interface for annotating photographs of the deep-sea *SoftwareX* 6 69–80
- UNEP and GRID-Arendal 2016 Marine Litter Vital Graphics.
 United Nations Environment Programme and
 GRID-Arendal, Nairobi and Arendal, p 57 (available at
 www.unep.org, www.grida.no)
- Martin E J, Thomas H, Caress D W and Hobson B W 2013 Seafloor mapping and imaging efforts using AUVs Proc. 18th Int. Symp. on Unmanned Untethered Submersible Technology (Portsmouth, New Hampshire)
- Matsuoka K, Nakashima T and Nagasawa N 2005 A review of ghost fishing: scientific approaches to evaluation and solutions Fish. Sci. 71 691–702
- Maximenko N *et al* 2019 Toward the integrated marine debris observing system *Front. Mar. Sci.* **6** 447
- Maximenko N, Hafner J, Kamachi M and Macfadyen A 2018 Numerical simulations of debris drift from the Great Japan Tsunami of 2011 and their verification with observational reports *Mar. Pollut. Bull.* 132 5–25
- Maximenko N A, Hafner J and Niiler P P 2012 Pathways of marine debris derived from trajectories of Lagrangian drifters *Mar. Pollut. Bull.* **65** 51–62
- Meyer-Kaiser K, Bergmann M, Soltwedel T and Klages M 2019 Recruitment of Arctic deep-sea invertebrates: results from a long-term hard-substrate colonization experiment at the long-term ecological research observatory HAUSGARTEN Limnol. Oceanogr. 64 1924–38
- Miętkiewicz R 2020 Dumped conventional warfare (munition) catalog of the Baltic Sea Mar. Environ. Res. 161 105057
- Miladinova S, Macias D, Stips A and Garcia-Gorriz E 2020 Identifying distribution and accumulation patterns of floating marine debris in the Black Sea *Mar. Pollut. Bull.* 153 110964
- Missiaen T, Henriet J-P and The Paardenmarkt Project Team 2002 Chemical munitions off the Belgian coast: an evaluation study *Chemical Munition Dump Sites in Coastal Environments*, ed T Missiaen and J-P Henriet (Belgium: Federal Office for Scientific, Technical and Cultural Affairs (OSTC)) pp 65–79
- Miyake H, Shibata H and Furushima Y 2011 Deep-sea litter study using deep-sea observation tools *Interdisciplinary Studies on Environmental Chemistry—Marine Environmental Modeling & Analysis*, ed K Omori, X Guo, N Yoshie, N Fujii, I C Handoh, A Isobe and S Tanabe (Tokyo, Japan: TERRAPUB) pp 261–9
- Molina Jack M E *et al* 2019 EMODnet marine litter data management at pan-European scale *Ocean Coast. Manag.* **181** 104930
- Möller T, Nilssen I and Nattkemper T W 2016 Change detection in marine observatory image streams using bi-domain feature clustering Proc. 23rd Int. Conf. on Pattern Recognition (ICPR) (Cancún Center, Cancún, México) pp 782–7
- Moore S L and Allen M J 2000 Distribution of anthropogenic and natural debris on the mainland shelf of the Southern California Bight *Mar. Pollut. Bull.* 40 83–88
- Mordecai G, Tyler P A, Masson D G and Huvenne V A I 2011 Litter in submarine canyons off the west coast of Portugal Deep-Sea Res. II 58 2489–96
- Moriarty M, Pedreschi D, Stokes D, Dransfeld L and Reid D G 2016 Spatial and temporal analysis of litter in the Celtic Sea from Groundfish survey data: lessons for monitoring *Mar. Pollut. Bull.* **103** 195–205
- Mountford A S and Morales Maqueda M A 2019 Eulerian Modeling of the three-dimensional distribution of seven

- popular microplastic types in the global ocean *J Geophys*. *Res. Oceans* 124 8558–73
- MSFD GES Technical Subgroup on Marine Litter 2011 Marine Litter—technical recommendations for the implementation of MSFD requirements *JRC Sc. Techn. Rep.* p 91
- Murray C C, Maximenko N and Lippiatt S 2018 The influx of marine debris from the Great Japan Tsunami of 2011 to North American shorelines *Mar. Pollut. Bull.* 132 26–32
- Napper I E and Thompson R C 2019 Environmental deterioration of biodegradable, oxo-biodegradable, compostable, and conventional plastic carrier bags in the sea, soil, and open-air over a 3 year period *Environ. Sci. Technol.* **53** 4775–83
- Nel D C and Nel J L 1999 Marine debris and fishing gear associated with seabirds at sub-Antarctic Marion island, 1996/97 and 1997/98: in relation to longline fishing activity CCAMLR Sci. 6 85–96
- Neves D, Sobral P and Pereira T 2015 Marine litter in bottom trawls off the Portuguese coast *Mar. Pollut. Bull.* **99** 301–4
- Newman J and Stakes D 1994 Tiburon: development of an ROV for ocean science research *IEEE Oceans'94 Conf. Proc.* (*Brest, France*) (https://doi.org.10.1109/OCEANS.1994.364092)
- Newman J B and Robison B H 1992 Development of a dedicated ROV for ocean science *Mar. Technol. Soc. J.* **26** 46–53
- Noack R 2018 Estonia is still clearing thousands of World War II mines from its waters The Washington Post, World Views, Oct. 26, 2018 (available at: www.washingtonpost.com/world/2018/10/26/estonia-mines/)
- Nornes S 2015 Testing new technology: underwater hyperspectral imager *Oceanblogs.org* (available at: www.oceanblogs.org/eadsm/2015/09/27/testing-new-technology-underwater-hyperspectral-imager/)
- Nunes J A C C, Sampaio C L S, Barros F and Leduc A O H C 2018 Plastic debris collars: an underreported stressor in tropical reef fishes *Mar. Pollut. Bull.* 129 802–5
- O'Donovan S et al 2018 Ecotoxicological effects of chemical contaminants adsorbed to microplastics in the clam Scrobicularia plana. Front. Mar. Sci. 5 143
- Onink V, Wichmann D, Delandmeter P and van Sebille E 2019
 The role of Ekman currents, geostrophy and Stokes drift in
 the accumulation of floating microplastic *J. Geophys. Res.*Oceans 124 1474–90
- Ontrup J, Ehnert N, Bergmann M and Nattkemper T 2009 BIIGLEWeb 2.0 enabled labelling and exploring of images from the Arctic deep-sea observatory HAUSGARTEN OCEANS 2009-Europe (Bremen, Germany) pp 1–7
- Orejas C *et al* 2009 Cold-water corals in the Cap de Creus canyon, northwestern Mediterranean: spatial distribution, density and anthropogenic impact *Mar. Ecol. Prog. Ser.* 397 37–51
- OSPAR Commission 2010 Overview of Past Dumping at Sea Of Weapons and Munitions in the OSPAR Maritime Area—2010 Update OSPAR Commission, Publication 519/2009, p 16 (available at: www.ospar.org/documents?v=7258)
- Parga Martínez K B, Tekman M B and Bergmann M 2020
 Temporal trends in marine litter at three stations of the
 HAUSGARTEN observatory in the Arctic deep sea *Front.*Mar. Sci. 5 321
- Parrish F A and Kazama T K 1992 Evaluation of ghost fishing in the Hawaiian lobster fishery Fish. Bull. **90** 720–5
- Patterson Edward J K *et al* 2020 Marine debris—an emerging threat to the reef areas of Gulf of Mannar, India *Mar. Pollut. Bull.* 151 110793
- Pedà C *et al* 2016 Intestinal alterations in European sea bass *Dicentrarchus labrax* (Linnaeus, 1758) exposed to microplastics: preliminary results *Environ. Pollut.* 212 251–6
- Pennington J T, Blum M and Chavez F P 2016 Seawater sampling by an autonomous underwater vehicle: 'Gulper' sample validation for nitrate, chlorophyll, phytoplankton, and primary production *Limnol. Oceanogr. Methods* 14 14–23
- Pham C K, Gomes-Pereira J N, Isidro E J, Santos R S and Morato T 2013 Abundance of litter on Condor Seamount (Azores, Portugal, Northeast Atlantic) *Deep-Sea Res.* II 98 204–8

- Pham C K *et al* 2020 Beaches of the Azores archipelago as transitory repositories for small plastic fragments floating in the North-East Atlantic *Environ. Pollut.* **263** 114494
- Pham C K *et al* 2014 Marine litter distribution and density in European Seas, from the shelves to deep basins *PloS One* **9** e95839
- Picheral M, Colin S and Irisson J-O 2017 EcoTaxa, a Tool for the Taxonomic Classification of Images (available at http://ecotaxa.obs-vlfr.fr)
- Pierdomenico M, Casalbore D and Chiocci F L 2019 Massive benthic litter funnelled to deep sea by flash-flood generated hyperpycnal flows *Sci. Rep.* **9** 5330
- Porter A, Lyons B P, Galloway T S and Lewis C 2018 Role of marine snows in microplastic fate and bioavailability *Environ. Sci. Technol.* **52** 7111–9
- Procter J, Hopkins F E, Fileman E S and Lindeque P K 2019 Smells good enough to eat: dimethyl sulfide (DMS) enhances copepod ingestion of microplastics *Mar. Pollut. Bull.* 138 1–6
- Puig P *et al* 2012 Ploughing the deep sea floor *Nature* 489 286–9
- Pusceddu A *et al* 2013 Major consequences of an intense dense shelf water cascading event on deep-sea benthic trophic conditions and meiofaunal biodiversity *Biogeosciences* **10** 2659–70
- Ramirez-Llodra E *et al* 2010 Deep, diverse and definitely different: unique attributes of the world's largest ecosystem *Biogeosciences* 7 2851–99
- Ramirez-Llodra E, De Mol B, Company J B, Coll M and Sardà F 2013 Effects of natural and anthropogenic processes in the distribution of marine litter in the deep Mediterranean Sea *Prog. Oceanogr.* **118** 273–87
- Ramirez-Llodra E et~al~2011 Man and the last great wilderness: human impact on the deep sea PloS~One~6~e22588
- Ramos-Musalem K and Allen S E 2020 The impact of initial tracer profile on the exchange and on-shelf distribution of tracers induced by a submarine canyon *J. Geophys. Res. Oceans* 125 e2019IC015785
- Reisser J *et al* 2014 Millimeter-sized marine plastics: a new pelagic habitat for microorganisms and invertebrates *PloS One* 9 e100289
- Renzi M and Blašković A 2020 Chemical fingerprint of plastic litter in sediments and holothurians from Croatia: assessment & relation to different environmental factors *Mar. Pollut. Bull.* **153** 110994
- Robison B H, Reisenbichler K R and Sherlock R E 2017 The coevolution of midwater research and ROV technology at MBARI *Oceanography* 30 26–37
- Rochman C M, Kurobe T, Flores I and Teh S J 2014 Early warning signs of endocrine disruption in adult fish from the ingestion of polyethylene with and without sorbed chemical pollutants from the marine environment Sci. Total Environ. 493 656–61
- Rodríguez Y and Pham C K 2017 Marine litter on the seafloor of the Faial-Pico Passage, Azores Archipelago *Mar. Pollut. Bull.* 116 448–53
- Romeo T *et al* 2015 First evidence of presence of plastic debris in stomach of large pelagic fish in the Mediterranean Sea *Mar. Pollut. Bull.* **95** 358–61
- Romeo T, Pedà C, Fossi M C, Andaloro F and Battaglia P 2016 First record of plastic debris in the stomach of Mediterranean lantern fishes *Acta Adriatica* **57** 115–24
- Ruhl H A 2013 RRS Discovery Cruise 377 & 378, 05-27 Jul 2012, Southampton to Southampton. Autonomous ecological surveying of the abyss: understanding mesoscale spatial heterogeneity at the Porcupine Abyssal Plain. National Oceanography Centre Cruise Report No. 23, Southampton, National Oceanography Centre, 73 p
- Ryan P G, Weideman E A, Perold V, Durholtz D and Fairweather T P 2020 A trawl survey of seafloor macrolitter on the South African continental shelf Mar. Pollut. Bull. 150 110741
- Saldanha H J *et al* 2003 The use of biofouling for ageing lost nets: a case study *Fish. Res.* **64** 141–50

- Saley A M et al 2019 Microplastic accumulation and biomagnification in a coastal marine reserve situated in a sparsely populated area Mar. Pollut. Bull. 146 54–59
- Salvadó J A *et al* 2013 Distribution of organochlorine compounds in superficial sediments from the Gulf of Lion, northwestern Mediterranean Sea *Prog. Oceanogr.* **118** 235–48
- Sampson D B 2011 The accuracy of self-reported fisheries data:

 Oregon trawl logbook fishing locations and retained catches

 Fish. Res. 112 59–76
- Savoca M S, Tyson C W, Mcgill M and Slager C J 2017 Odours from marine plastic debris induce food search behaviours in a forage fish *Proc. R. Soc.* B **284** 20171000
- Savoca M S, Wohlfeil M E, Ebeler S E and Nevitt G A 2016 Marine plastic debris emits a keystone infochemical for olfactory foraging seabirds *Sci. Adv.* 2 e1600395
- Schlining B M and Jacobsen Stout N 2006 MBARI's video annotation and reference system *OCEANS 2006 (Boston, MA, USA)* pp 1–5
- Schlining K *et al* 2013 Debris in the deep: using a 22-year video annotation database to survey marine litter in Monterey Canyon, central California, USA *Deep-Sea Res.* I 79 96–105
- Schoening T, Kuhn T, Bergmann M and Nattkemper T W 2015 DELPHI—fast and adaptive computational laser point detection and visual footprint quantification for arbitrary underwater image collections *Front. Mar. Sci.* 2 20
- Schoening T, Osterloff J and Nattkemper T W 2016
 RecoMIA—recommendations for marine image annotation:
 lessons learned and future directions *Front. Mar. Sci.* **3** 59
- Schulz M, Bergmann M, von Juterzenka K and Soltwedel T 2010 Colonisation of hard substrata along a channel system in the deep Greenland Sea *Polar Biol.* 33 1359–69
- Schulz M, Krone R, Dederer G, Wätjen K and Matthies M 2015 Comparative analysis of time series of marine litter surveyed on beaches and the seafloor in the southeastern North Sea *Mar. Environ. Res.* **106** 61–67
- Scopetani C *et al* 2018 Ingested microplastic as a two-way transporter for PBDEs in *Talitrus saltator Environ. Res.* 167 411–7
- Selvam K et al 2021 Abundance, composition and sources of marine debris trawled-up in the fishing grounds along the north-east Arabian coast Sci. Total Environ. 751 141771
- Sheehan E V, Rees A, Bridger D, Williams T and Hall-Spencer J M 2017 Strandings of NE Atlantic gorgonians *Biol. Conserv.* 209 482–7
- Shimanaga M and Yanagi K 2016 The Ryukyu Trench may function as a 'depocenter' for anthropogenic marine litter *J. Oceanogr.* 72 895–903
- Sibenac M et al 2002 Modular AUV for routine deep water science operations OCEANS '02 MTS/IEEE (Biloxi, Mississippi) vol 1 pp 167–72
- Singh H et al 2004a Imaging coral I: imaging coral habitats with the SeaBED AUV Subsurface Sens. Technol. Appl. 5 25–42
- Singh H et al 2004b Seabed AUV offers new platform for high-resolution imaging EOS, Trans. Am. Geophys. Union 85 289, 294–5
- Smith S D A 2012 Marine debris: A proximate threat to marine sustainability in Bootless Bay, Papua New Guinea *Mar. Pollut. Bull.* **64** 1880–3
- Steri M F, Delandmeter P and van Sebille E 2020 Influence of barotropic tidal currents on transport and accumulation of floating microplastics in the global open ocean *J. Geophys.* Res. Oceans 125 e2019JC015583
- Stevens B G, Vining I, Byersdorfer S and Donaldson W 2000 Ghost fishing by Tanner crab (*Chionoecetes bairdi*) pots off Kodiak, Alaska: pot density and catch per trap as determined from sidescan sonar and pot recovery data *Fish. Bull.* **98** 389–99
- Sullivan M et al 2019 Identification, recovery, and impact of ghost fishing gear in the Mullica River-Great Bay Estuary (New Jersey, USA): stakeholder-driven restoration for smaller-scale systems Mar. Pollut. Bull. 138
- Sutherland D L 1983 Results of a survey of the south-Florida fish-trap fishing grounds using a manned submersible Northeast Gulf Sci. 6 179–83

- Szarejko A and Namieśnik J 2009 The Baltic Sea as a dumping site of chemical munitions and chemical warfare agents *Chem. Ecol.* **25** 13–26
- Taylor J R et al 2014 Deep-sea faunal communities associated with a lost intermodal shipping container in the Monterey Bay National Marine Sanctuary, CA Mar. Pollut. Bull. 83 92–106
- Tekman M B, Krumpen T and Bergmann M 2017 Marine litter on deep Arctic seafloor continues to increase and spreads to the North at the HAUSGARTEN observatory *Deep-Sea Res.* I 120 88–99
- Tekman M B *et al* 2020 Tying up loose ends of microplastic pollution in the Arctic: distribution from the sea surface, through the water column to deep-sea sediments at the HAUSGARTEN observatory *Environ. Sci. Technol.* 54 4079–90
- Teuten E L *et al* 2009 Transport and release of chemicals from plastics to the environment and to wildlife *Phil. Trans. R. Soc.* B 364 2027–45
- Thiel M *et al* 2013 Anthropogenic marine debris in the coastal environment: a multi-year comparison between coastal waters and local shores *Mar. Pollut. Bull.* 71 307–16
- Thompson R C *et al* 2004 Lost at sea: where is all the plastic? *Science* 304 838
- Thurstan R H, Brockington S and Roberts C M 2010 The effects of 118 years of industrial fishing on UK bottom trawl fisheries Nat. Commun. 1 15
- Tubau X, Canals M, Lastras G and Rayo X 2015 Marine litter on the floor of deep submarine canyons of the Northwestern Mediterranean Sea: the role of hydrodynamic processes *Prog. Oceanogr.* **134** 379–403
- UN 2013 Resolution adopted by the General Assembly on 20 December 2013 on the report of the Second Committee [((A/68/438)]68/208): Cooperative measures to assess and increase awareness of environmental effects related to waste originating from chemical munitions dumped at sea
- UNEA several years Resolutions and decisions on marine litter (available at: http://web.unep.org/environmentassembly/unenvironment-assembly-and-governing-council)
- UNEP 2005 Marine Litter, an Analytical Overview (Nairobi, Kenya: United Nations Environment Program) p 47
- UNEP 2009 Marine Litter: A Global Challenge (Nairobi: UNEP) p 232 (available at: https://wedocs.unep.org/bitstream/ handle/20.500.11822/10744/MarineLitterAglobal Challenge.pdf?sequence=1&isAllowed=y)
- Uneputty P and Evans S M 1997 The impact of plastic debris on the biota of tidal flats in Ambon Bay (eastern Indonesia) *Mar. Environ. Res.* 44 233–42
- Urban-Malinga B *et al* 2018 Marine litter on the seafloor of the southern Baltic *Mar. Pollut. Bull.* **127** 612–7
- Van Cauwenberghe L, Vanreusel A, Mees J and Janssen C R 2013 Microplastic pollution in deep-sea sediments *Environ*. *Pollut*. **182** 495–9
- van den Beld I M J *et al* 2017 Marine litter in submarine canyons of the Bay of Biscay *Deep-Sea Res. II* 145 142–52
- van Sebille E *et al* 2020 The physical oceanography of the transport of floating marine debris *Environ. Res. Lett.* **15** 023003
- van Sebille E *et al* 2018 Lagrangian ocean analysis: fundamentals and practices *Ocean Model.* **121** 49–75
- van Sebille E *et al* 2015 A global inventory of small floating plastic debris *Environ. Res. Lett.* **10** 124006
- Vic C, Gula J, Roullet G and Pradillon F 2018 Dispersion of deep-sea hydrothermal vent effluents and larvae by submesoscale and tidal currents *Deep Sea Res.* I 133 1–18

- Vlasblom M 2018 The manufacture, properties, and applications of high-strength, high-modulus polyethylene fibers Handbook of Properties of Textile and Technical Fibres (Ebook), ed A R Bunsell (Amsterdam: Elsevier) pp 609–755
- Ward C P and Reddy C M 2020 We need better data about the environmental persistence of plastic goods *Proc. Natl Acad. Sci.* 117 14618–21
- Watters D L, Yoklavich M M, Love M S and Schroeder D M 2010 Assessing marine debris in deep seafloor habitats off California *Mar. Pollut. Bull.* **60** 131–8
- Wei C-L, Rowe G T, Nunnally C C and Wicksten M K 2012 Anthropogenic 'Litter' and macrophyte detritus in the deep Northern Gulf of Mexico Mar. Pollut. Bull. 64 966–73
- Welden N A C and Cowie P R 2016 Environment and gut morphology influence microplastic retention in langoustine, Nephrops norvegicus Environ. Pollut. 214 859–65
- Werner S et al 2016 Harm caused by marine litter, MSFD GES TG Marine Litter–Thematic report. Publ. Off. EU, JRC Technical report (EUR 28317 E), p 89
- White H K, Commy R N, Macdonald I R and Reddy C M 2016 Methods of oil detection in response to the Deepwater Horizon oil spill *Oceanography* 29 76–87
- Wichmann D, Delandmeter P and van Sebille E 2019 Influence of near-surface currents on the global dispersal of marine microplastic J. Geophys. Res. Oceans 124 6086–96
- Wieczorek A M, Croot P L, Lombard F, Sheahan J N and Doyle T K 2019 Microplastic ingestion by gelatinous zooplankton may lower efficiency of the biological pump *Environ. Sci. Technol.* 53 5387–95
- Williams S B *et al* 2010 Autonomous underwater vehicle-assisted surveying of drowned reefs on the shelf edge of the Great Barrier Reef, Australia *J. Field Robot.* **27** 675–97
- Woodall L C, Robinson L F, Rogers A D, Narayanaswamy B E and Paterson G L J 2015 Deep-sea litter: a comparison of seamounts, banks and a ridge in the Atlantic and Indian Oceans reveals both environmental and anthropogenic factors impact accumulation and composition *Front. Mar. Sci.* 2 1–10
- Woodall L C *et al* 2014 The deep sea is a major sink for microplastic debris *R. Soc. Open Sci.* 1 140317
- Wright S L, Thompson R C and Galloway T S 2013 The physical impacts of microplastics on marine organisms: a review *Environ. Pollut.* **178** 483–92
- Wulff T, Bauerfeind E and von Appen W-J 2016 Physical and ecological processes at a moving ice edge in the Fram Strait as observed with an AUV *Deep Sea Res. Part I Oceanogr. Res. Pap.* 115 253–64
- Yoshikawa T and Asoh K 2004 Entanglement of monofilament fishing lines and coral death *Biol. Conserv.* 117 557–60
- Zettler E R, Mincer T J and Amaral-Zettler L A 2013 Life in the 'plastisphere': microbial communities on plastic marine debris *Environ. Sci. Technol.* 47 7137–49
- Zurowietz M, Langenkämper D, Hosking B, Ruhl H A and Nattkemper T W 2018 MAIA—a machine learning assisted image annotation method for environmental monitoring and exploration *PloS One* **13** e0207498
- Zurowietz M, Langenkämper D and Nattkemper T W 2019 BIIGLE2Go—a scalable image annotation system for easy deployment on cruises *Proc. of IEEE OCEANS 2019* (*Marseille, France*)